








HOW TO HAVE A GREAT MEETING

- 1. Use **chatbox to share comments** and **Q&A to ask questions** during presentations.
- 2. **Raise your hand** to ask a question or make a comment during the discussion portion
- 3. **Be mindful and courteous** with other attendees, the panelists, and the support team





TONIGHT'S PRESENTATIONS

- 1. Planning the Future of the Greater Philadelphia Region Amani Bey, *Planner*
- 2. What is the Transportation Improvement Program (TIP) and Why is it Important?

Travis Spotts, Capital Program Coordinator

- 3. TIP Selection Process and Resident Feedback
 Alyson Dressman, Capital Project Planner
- 4. Improving Safety on Route 291 From TCDI to the TIP Delaware County Planning Department

Cathy Spahr, Transportation Planner, Delaware County

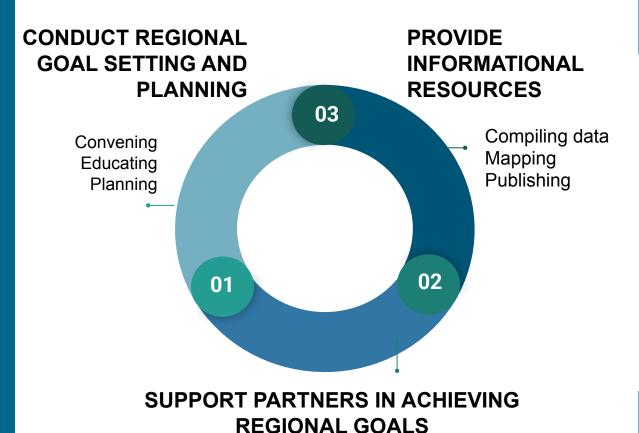


WHAT IS DVRPC?

Federally designated MPO for the Greater Philadelphia region:

- Two States
- Nine Counties
- One Large City
- Three Smaller Cities
- 350 Municipalities
- Thousands of Neighborhoods

DVRPC acts as a mix of government agency, planning consultant, and foundation



Assisting
Pass-through funding
Project managing

What is the Public Participation Task Force?

A forum sponsored by DVRPC and managed by the Office of Communication and Engagement (OCE) that is dedicated to empowering residents to get involved in regional planning through the following:

- Providing ongoing access to the regional planning and decision-making process
- Distributing DVRPC information to organizations and communities across the region
- Assisting the Commission in implementing public outreach strategies





Paning for 2050:

An Overview of DVRPC's Long-Range Planning Process

Amani Bey
DVRPC Office of Long-Range Planning
Public Participation Task Force Meeting
March 13, 2025



Long-Range Plans at DVRPC

- Essential for Federal Funding
- ≥20-Year Planning Horizon Updated Every 4 Years
- Fiscally-Constrained Financial Plan and Policy Document
- Transportation Investments Aligned with Regional Vision & Strategies
- Supports All Transportation Modes
- 30-Day Public Comment Period



Connections 2050

- \$67.3 B in spending 2022-2050
- 250+ projects, Funded and Unfunded
- Preserving our system and making improvements
- Transit, bridges, interchanges, safety, bike trails, sidewalk improvements

I-76/I-676 Bridges and Pavement, Camden

Replace bridge decks and superstructure of I-76/I-676 in several places. Two bridges will be widened. (2022–2025)



SEPTA Trolley Modernization, Delaware/Philadelphia

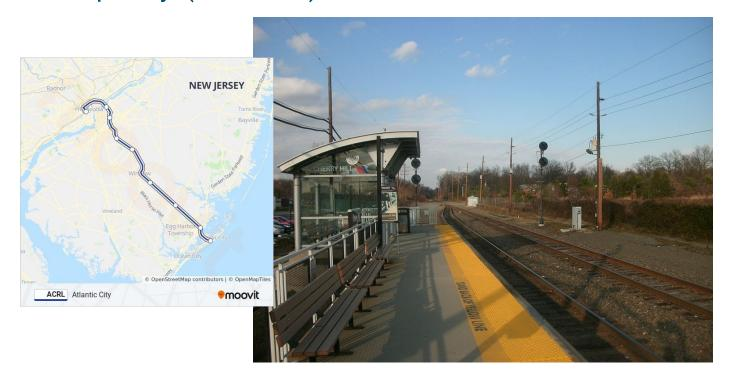
Replace existing trolley fleet with ADA-compliant trolleys to expand capacity and provide faster, more reliable service.(2022–2040)





Atlantic City Line Investments for Added Frequency, Camden/Philadelphia

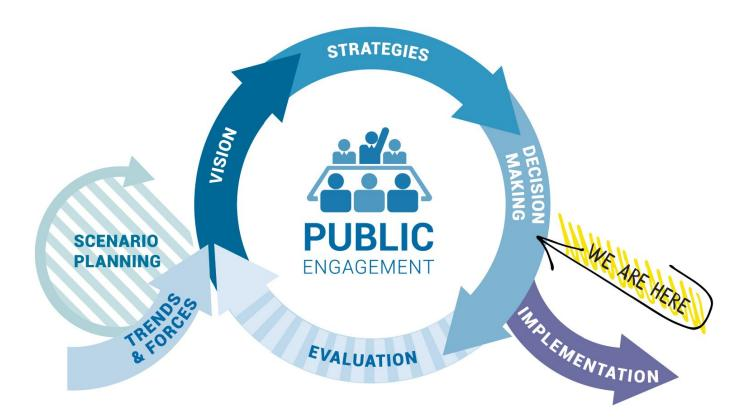
Siding and station improvements, as well as new vehicles for increased service frequency. (Unfunded).







Long-Range Planning Process



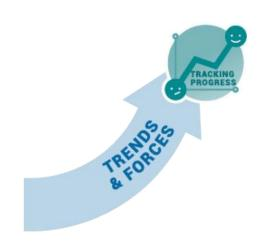


1. Start with Public & Stakeholders





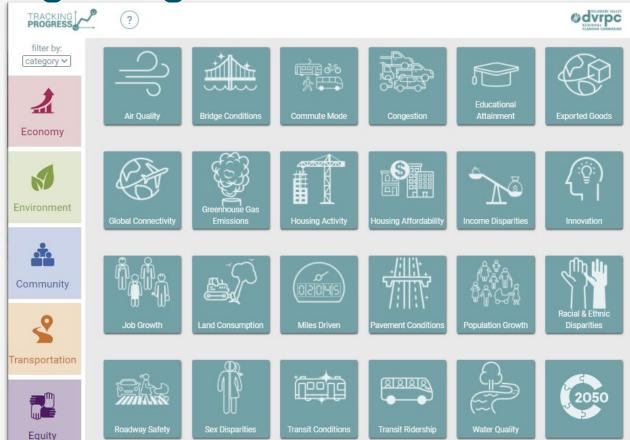
2. Consider What's Shaping the Region







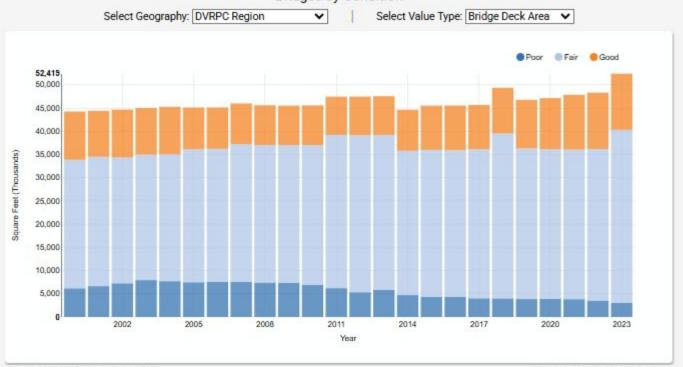
Tracking Progress





Tracking Progress

Bridges by Condition





3. Conduct Exploratory Scenario Planning









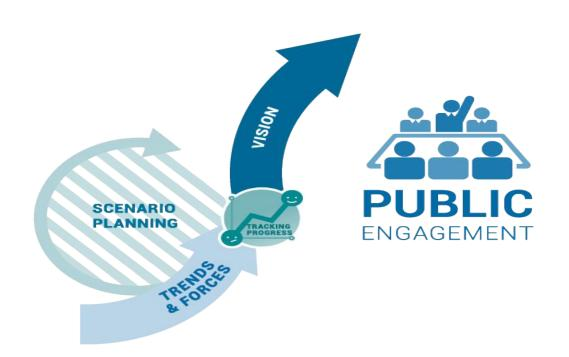
Scenarios







4. Create a Vision for the Future





UPDATE:

onnections
2050

odvrpc

The 2050 Vision is: an

EQUITABLE, RESILIENT, SUSTAINABLE

Greater Philadelphia region that provides...


A safe, modern, multimodal TRANSPORTATION network for all

TRANSPORTATION GOALS:

A transportation system that is, and feels, **SAFE AND SECURE** for all

Connected and integrated transportation modes in a STATE OF GOOD REPAIR

REDUCED
CAR-DEPENDENCY and per-capita VMT



A reliable and affordable clean ENERGY future built to mitigate and withstand the effects of CLIMATE change

ENERGY & CLIMATE GOALS:

NET-ZERO greenhouse gas **EMISSIONS** by 2050

An energy supply that is RELIABLE, EFFICIENT, AND RESILIENT to climate-related disruptions

An AFFORDABLE, SAFE, HEALTHY, and just clean energy transition




A preserved and restored natural **ENVIRONMENT** and healthy ecological systems

ENVIRONMENT GOALS:

Open space and NATURE-BASED SOLUTIONS that adequately adapt to and minimize the impacts of climate change in the region

HEALTHY AIR AND WATER for people and wildlife

EQUITABLE ACCESS to high-quality parks, natural areas, and passive recreational opportunities




Inclusive, healthy, and walkable COMMUNITIES

COMMUNITIES GOALS:

Accessible and AFFORDABLE HOUSING OPTIONS, and cost of living that accommodate all ages and incomes

INFILL DEVELOPMENT that creates and protects the unique qualities and sense of place in the region's communities and neighborhoods

Racially and socioeconomically INTEGRATED NEIGHBORHOODS with quality education that is accessible to all




An innovative and connected **ECONOMY** with prosperity for all residents and businesses

ECONOMY GOALS:

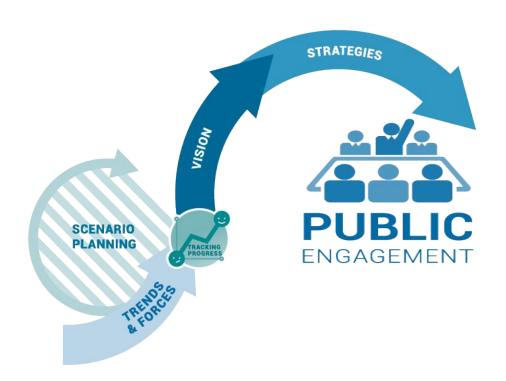
A well-trained and adaptable REGIONAL WORKFORCE

DIVERSITY of regional economic sectors

Reliable physical and digital access to regional, national, and global RESOURCES AND MARKETS

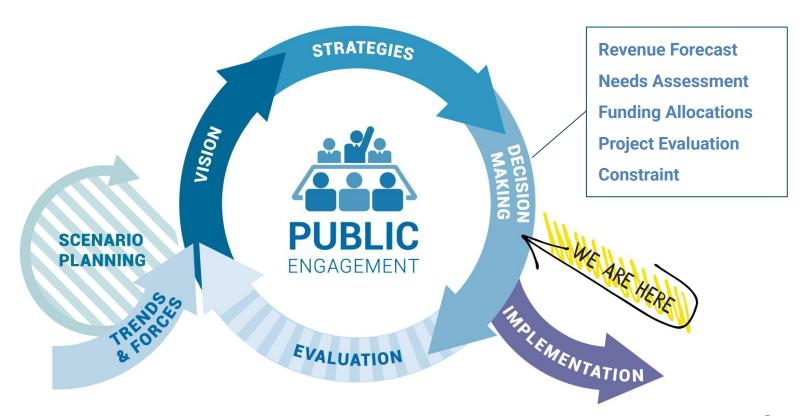


5. Identify Strategies to Achieve the Vision





6. Make Decisions that Support the Vision





Regional Transportation Need Compared to Available Funding

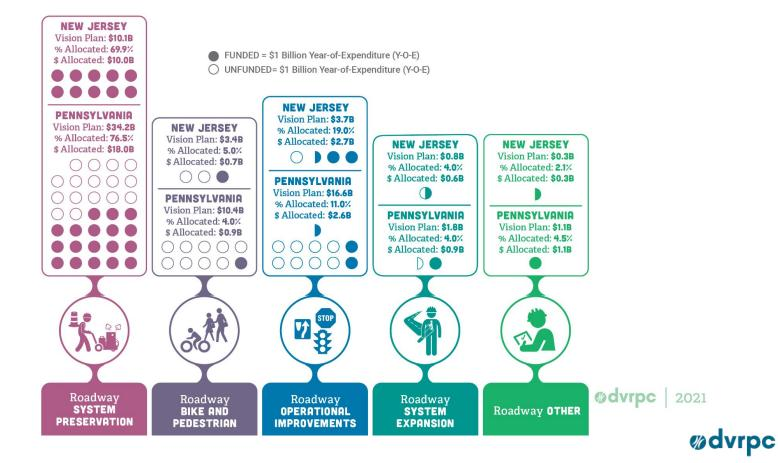


All figures in billions of year-of-expenditure dollars.'

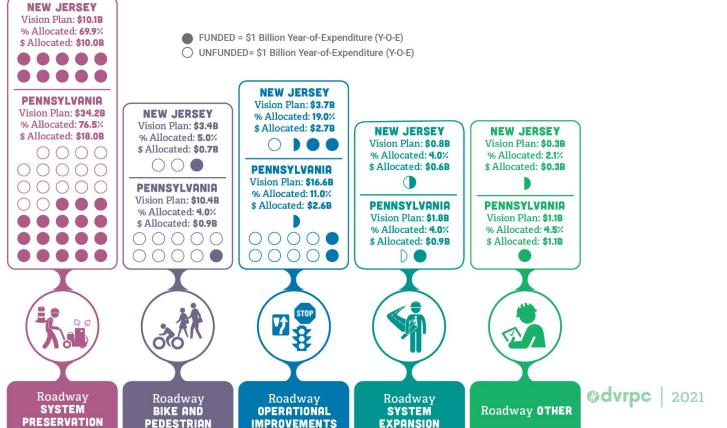
%dvrpc | 2021



Allocating Roadway Funds by Project Category

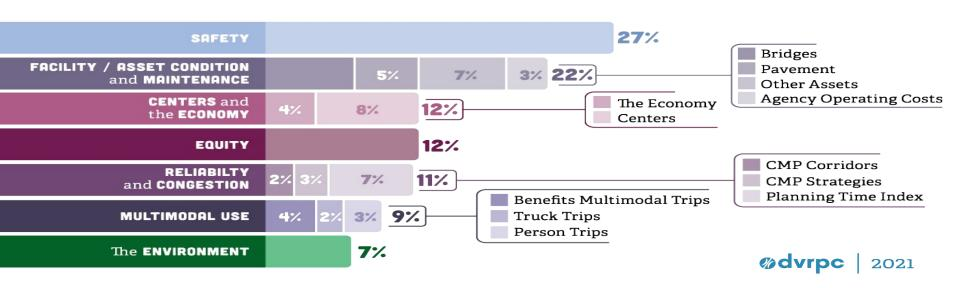


Allocating Transit Funds by Project Category





Decision Making that Supports the Regional Vision





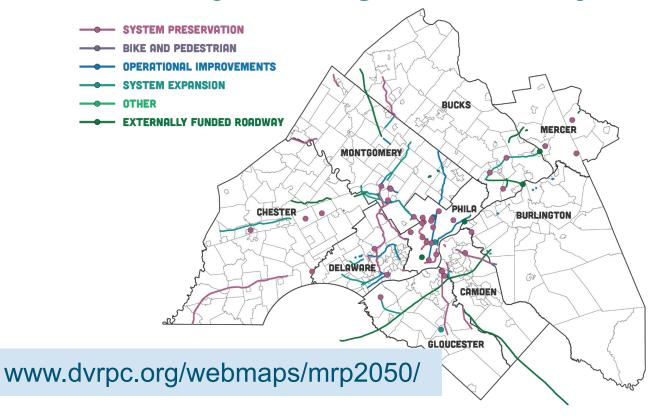






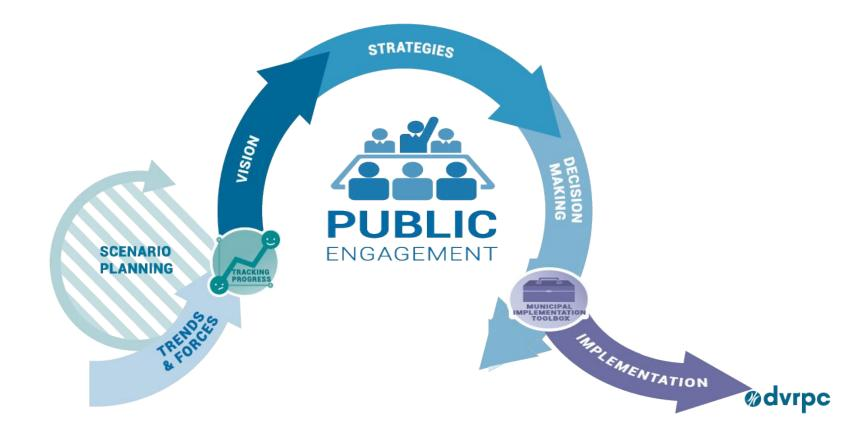


Major Regional Projects








7. Work to Implement



DVRPC Programs Help to Implement the Plan









Municipal Implementation Toolbox

Search Tools:

Filter by Focus Filter by Principle:

Area:

Equity





Sustainability





Resiliency







Search results: 25

Age Friendly Communities ()











Age-friendly communities are places where both the young and old can move about safely and enjoyably. Planning for agefriendly communities means that every resident has the right to participate in decision making; access to high-quality public s...

Broadband Universal Access (A









Communities that will thrive in this century are those with the essential infrastructure needed for manufacturers, retailers, farms, and service industries to operate efficiently. This infrastructure includes the "internet superhighway," with ade...

Build Missing Middle Housing ()









Missing Middle Housing refers to a range of multiunit or clustered housing types, such as duplexes, courtyard apartments, and townhouses, that are compatible in scale with single-family homes. When properly designed, these housing types ...

Municipal Implementation Toolbox


Universal Design and Visitability



Credit: DVRPC

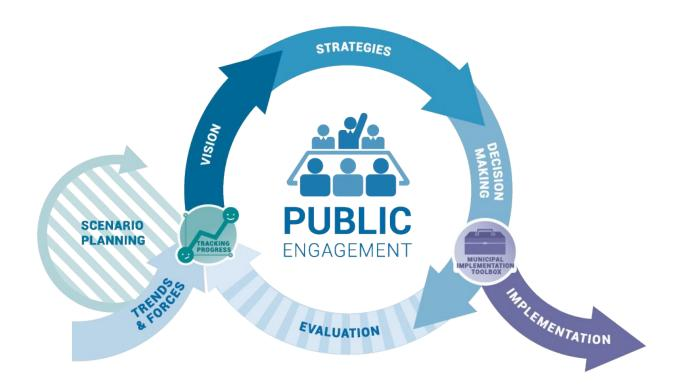
Universal design aims to make products and environments usable by all people to the greatest extent possible, without the need for adaptation or specialized design. For example, curb ramps make it easier for people to cross a street, whether they are young, old, pregnant, on crutches, on a bike, or in a wheelchair. Visitability is a design approach for new housing that aims to enable anyone who uses a wheelchair or other mobility device to visit. A social visit requires the ability to get into the house, to pass through interior doorways, and be able to access a bathroom. As a result, the basic design elements of a visitable home are:

- one zero-step entrance to a home approachable by an accessible route;
- 32" clearances at doorways and 36"-wide hallways; and





8. Evaluate the Plan





Next Steps

- www.dvrpc.org/plan for resources and email notification sign-up
- Summer Public Comment Period for Update:
 Connections 2050



Thank you!

Contact:

www.dvrpc.org/plan

Irp@dvrpc.org

abey@dvrpc.org

idavis@dvrpc.org



March 13, 2025 **DVRPC PPTF**





















What is the Transportation Improvement Program (TIP) and Why is it Important?





Metropolitan Transportation Planning Process

Planning

Where do we want to go?

%dvrpc onnections 2050



What will it take?

Project Implementation & Evaluation

Let's do it!
How did we do?









United States Title 23 CFR § 450.326: TIP required to spend federal \$

- TIP represents a list of priority federal and state funded capital transportation projects in the DVRPC region.
- Must be consistent with LRP, CMP, and AQ
- Federal Fiscal Year (FY): Oct 1 Sept 30
- Multi-year program that is updated every two years in the DVRPC region





United States Title 23 CFR § 450.326: TIP required to spend federal \$

- Financially constrained infrastructure program
- Best estimate of project schedules and costs
- Not a grant of money; based on reimbursements
- Not guaranteed funding





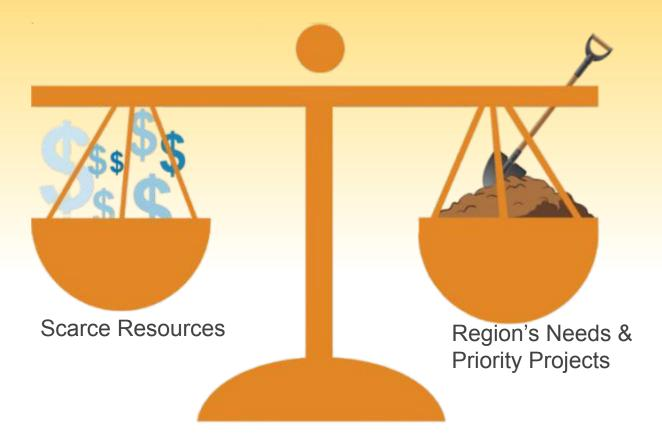
The TIP is multimodal.

- Bicycle/Pedestrian Improvements
- Streetscape Improvements
- Bridge Repair/Replacement
- Roadway Rehab
- Roadway New Capacity
- Intersection/Interchange Improvements
- Signal/ITS Improvements
- Transit Improvements
- Other





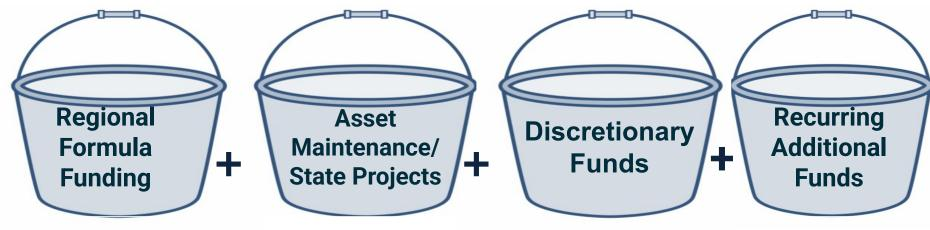
Regional consensus is crucial, and so is your feedback!







Regional Funding



Examples:

NHPP

STBGP

CMAQ

HSIP

Carbon

Reduction

NJ:

Statewide Program

PA:Interstate
Management
Program (IMP) for
Interstate Roadways
in Bucks, Delaware,
Montgomery, &
Phila. Counties

RAISE, Safe Streets for All, MEGA/INFRA

FTA New Starts/Small Starts

State Grants

Congressional Earmarks

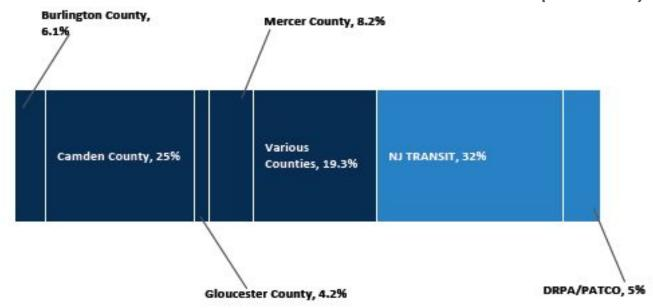




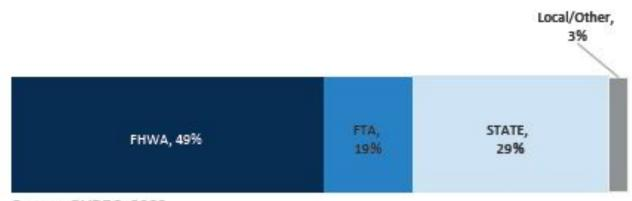


FY2024 NJ TIP Funding

FY2024 NJ TIP: \$2.327 B of the First-Four Years (FY24-27)



BY FUNDING SOURCE

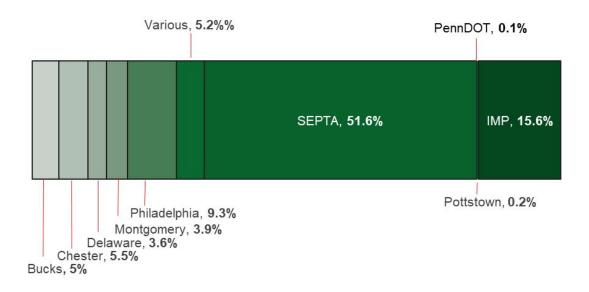


@dvrpc



FY2025 TIP for PA

Funds by County & Operator












TIP is maintained throughout its life.

TİP

 Current TIP stays active and is dynamic until federal agencies approve an updated TIP.

- TIP Actions
 - Amendments
 - Modifications

 Formal actions must go before the DVRPC Board for review and approval.





Bridges over Vine Street Expressway in Philadelphia

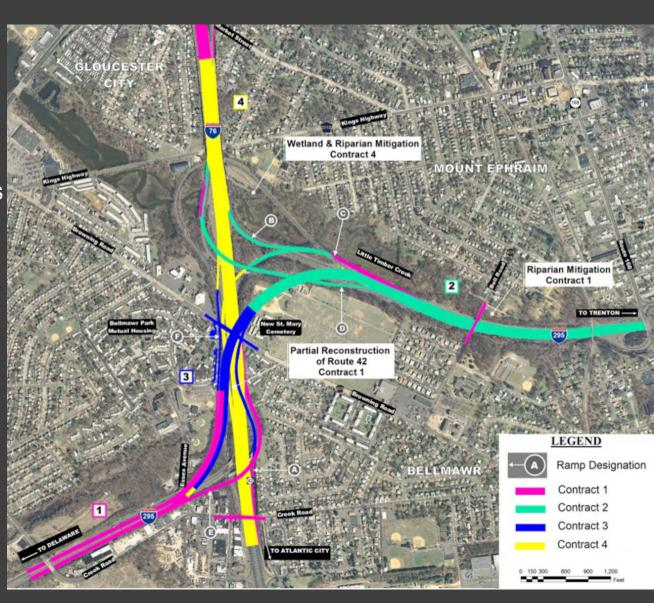




I-295/I-76/Route 42 Direct Connection

- Address traffic congestion
- Broken out into 4 different projects
- Listed on previous NJ TIPs





Portzer Road and Old Bethlehem Pike Roundabout





Safe Routes to School NJ

HADDON HEIGHTS SCHOOL DISTRICT

ATLANTIC AVENUE • GLENVIEW AVENUE • SEVENTH AVENUE









JUNE, 2018 SCHOOL TRAVEL PLAN















4A Eves Drive, Suite 114, Marlton, NJ 08053 P: 856.596.8228 F: 856.983.0388 www.driveless.com

Sponsored by the New Jersey Department of Transportation with funding from the Federal Highway Administration.



5th Street/Independence Hall Station





Delaware River Heritage Trail - Route 130 Bypass



I-95 CAP and South Street Pedestrian Bridge







Draft DVRPC FY2026 TIP for New Jersey

Public Comment Period anticipated to open in mid July and will conclude in mid August



TIP Project Record Example:

DVRPC FY2024 TIP for New Jersey

New Jersey Highway Program

Final Version

Burlington

DB# D2018

Bridge No. C4.13 over Parkers Creek on Centerton Road

AQCODE: S19

With the permanent closure of County Bridge 03C40 04 over the Rancoca's Creek, this County Bridge #C4.13 is a primary connector for individuals travelling between Willingboro & Westampton Townships to Mount Laurel & Moorestown Townships. This section of Centerton Road is also one of the main roads that leads to the entrance and exit of I-295 interchange (43 A&B). County Bridge #C4.13 carries 2 lanes of opposing traffic and approximately 3.5' shoulders on each side of the road. The bridge currently lacks sidewalks and does not have bicycle compatible shoulders. Major improvements are needed for this bridge due to the structure's age (over 100 years), structurally deficient status and scour critical status, and it is functionally obsolete. Whether the bridge will be rehabilitated or replaced, the construction work will address the structural deficiencies, scour problems, non-standard bridge width and bicycle & pedestrian compatibility. The project will also include roadway improvements (guiderall, paving, sidewalk), as well as installation of scour countermeasures.

CMP:

Municipalities:

Moorestown Township, Mount Laurel Township

OS Program Subcategory:

Project Manager.

Improvement Type:

Buerk, Jesse

Mileposts:

U.A.

Bridge Repair/Replacement

Planning Center: None

CIS Program Category: Local System Support

IPD:

Spansor: Burlington County

Local Project Y

Mappest Y

TIP Program Years (In Millions)

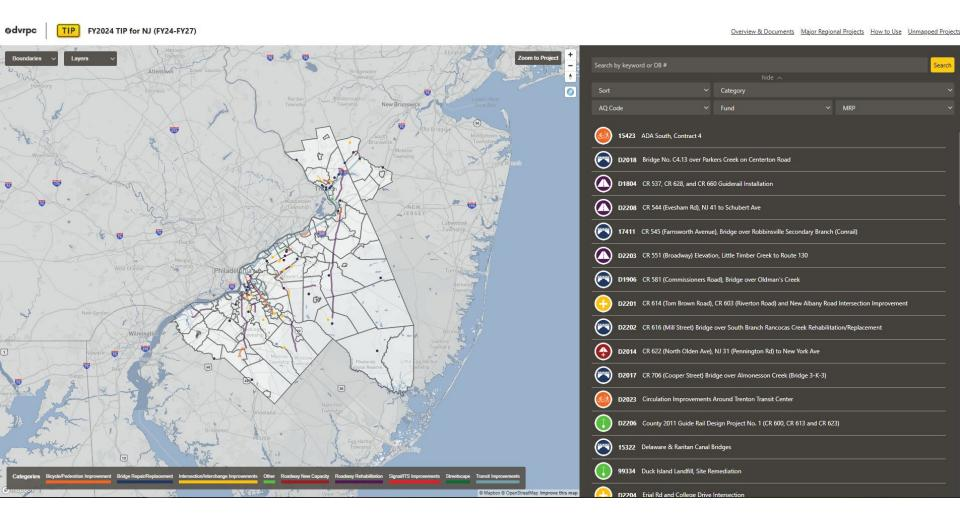
Later Fiscal Years (In Millions)

Fiscal Year Total		0.900	irst Four Ye	1.100	000	4.041	3.362	Inter Fiscel	-	7.403	
FD	STEEPRHILA	2222		1.100	!						
PE	STEGPRALA	0.900									
CON	STEGPRALA					4.041	3.362				
Phase	Fund	2024	2025	2026	2027	2029	2029	2030	2021	2032	2033





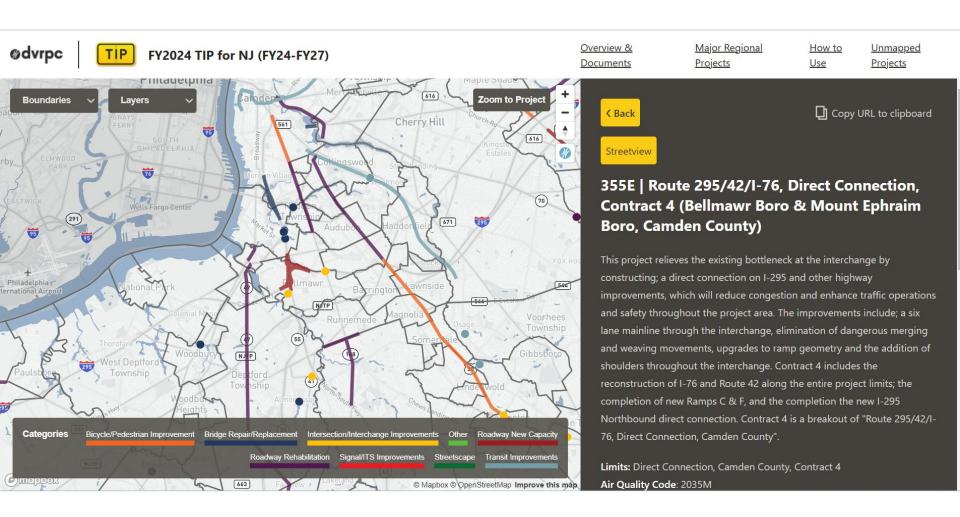
Webmap



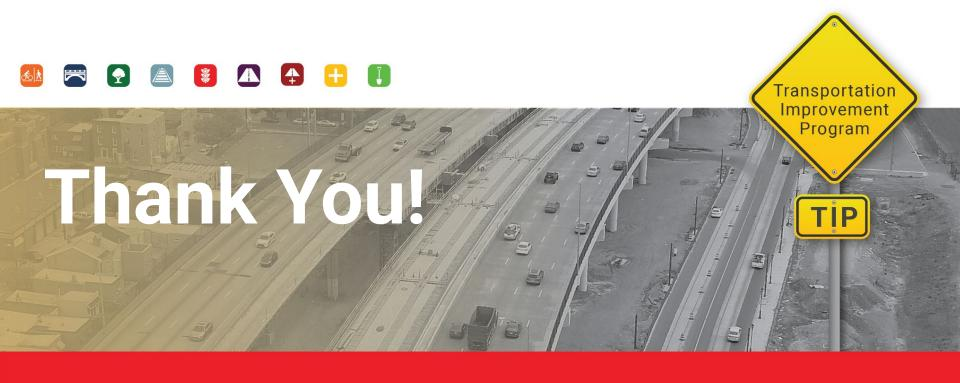




Webmap







Travis SpottsCapital Program Coordinator
215-238-2894/tspotts@dvrpc.org



www.dvrpc.org/TIP





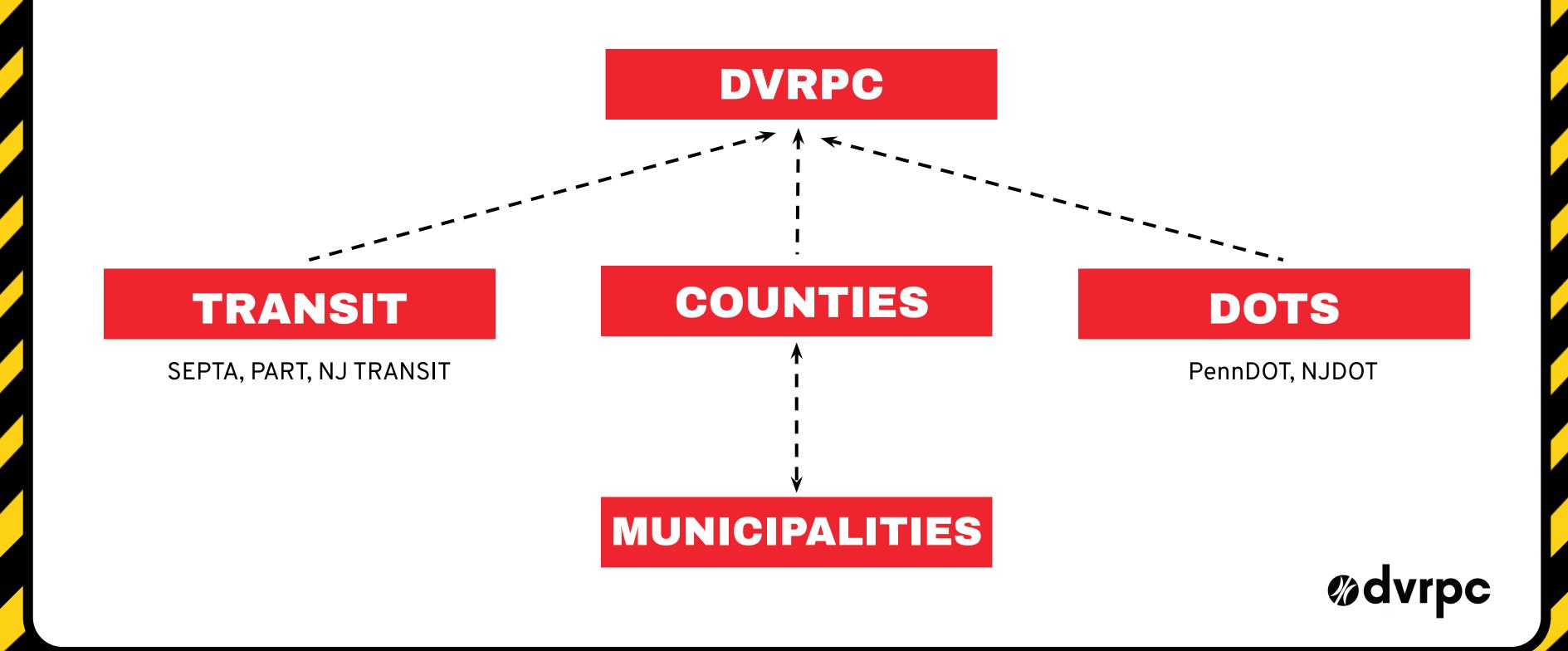
TIP Project Selection & Resident Feedback

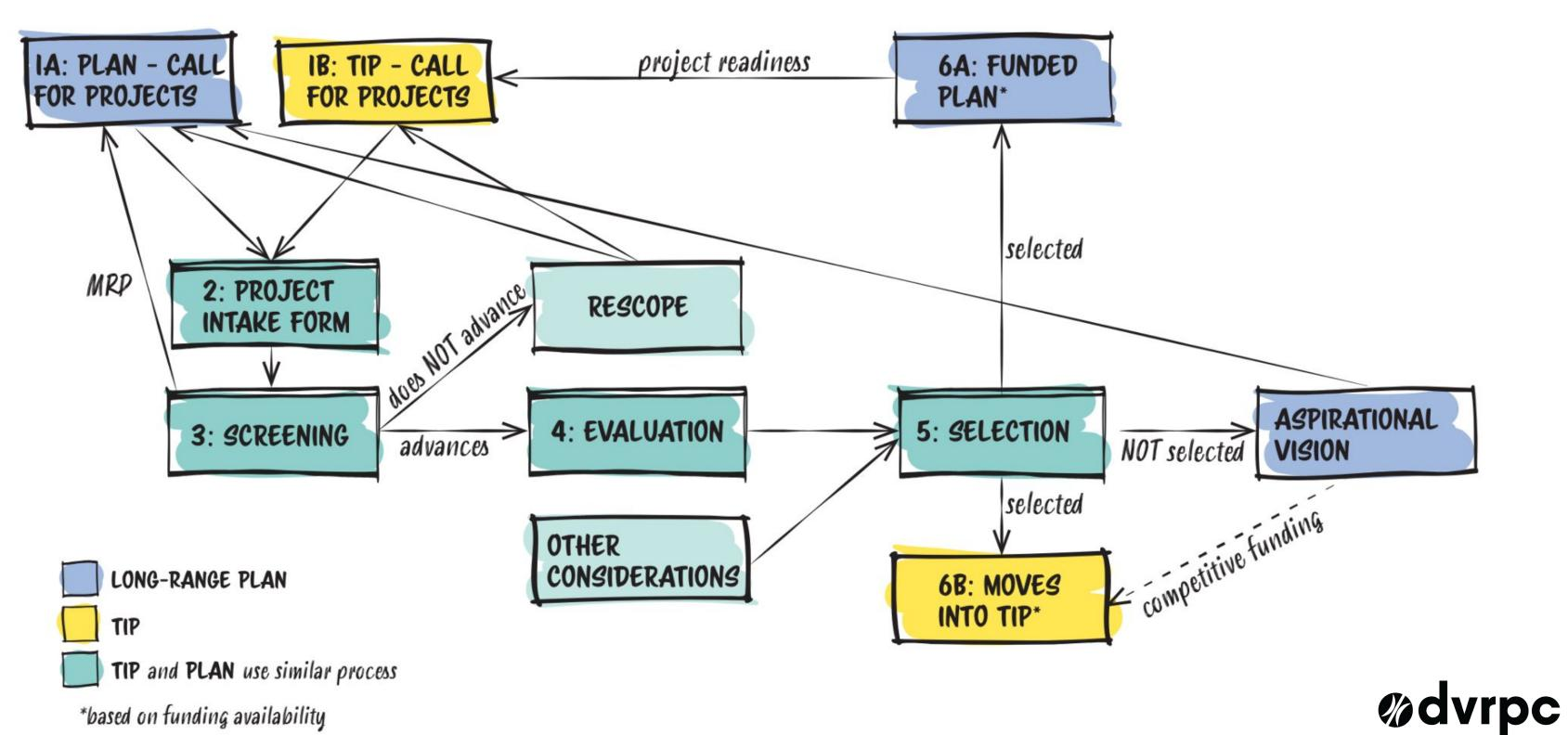
Alyson Dressman, Senior Planner

Office of Capital Programs & Project Development



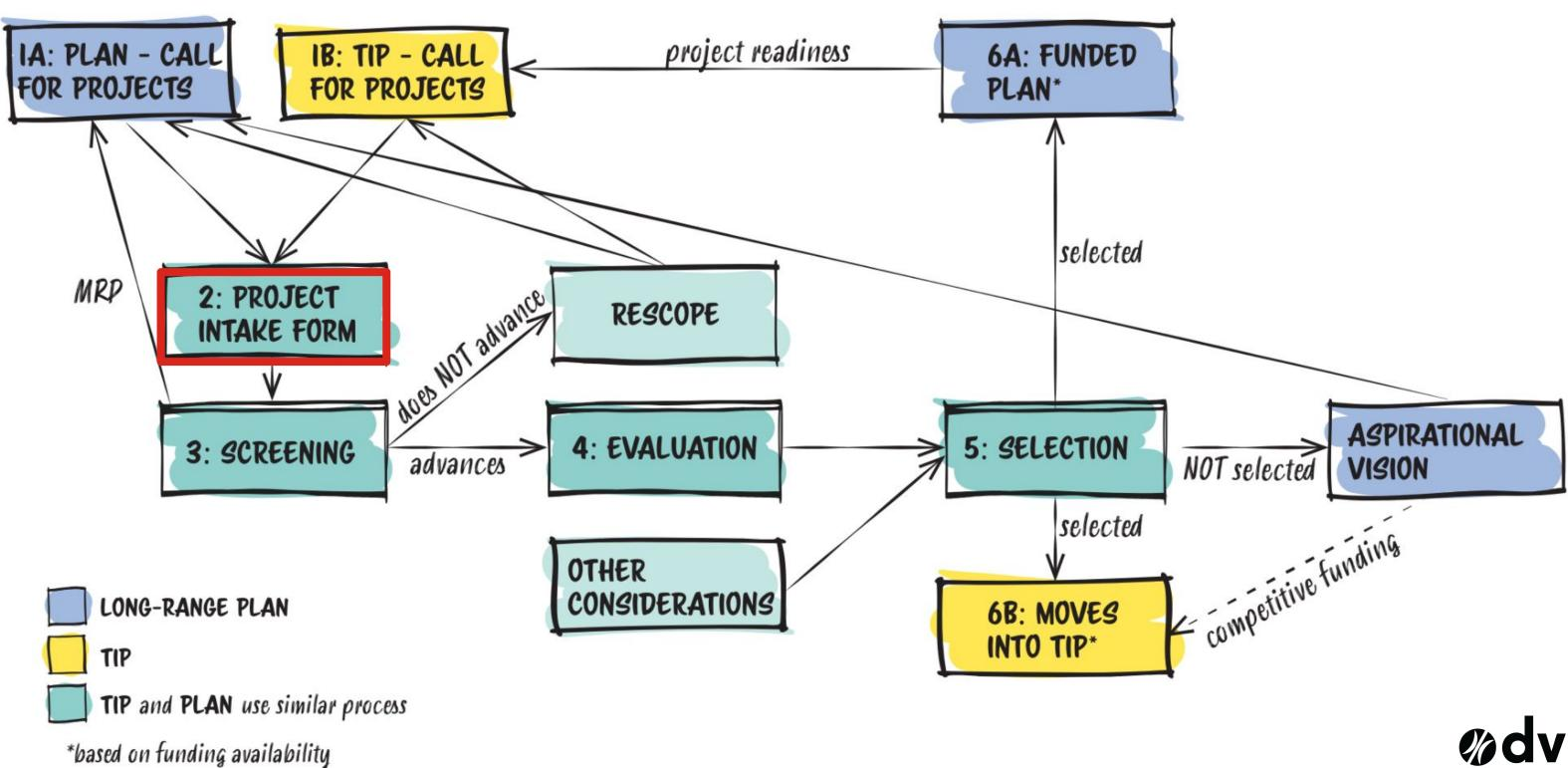
Where do TIP Projects Come From?



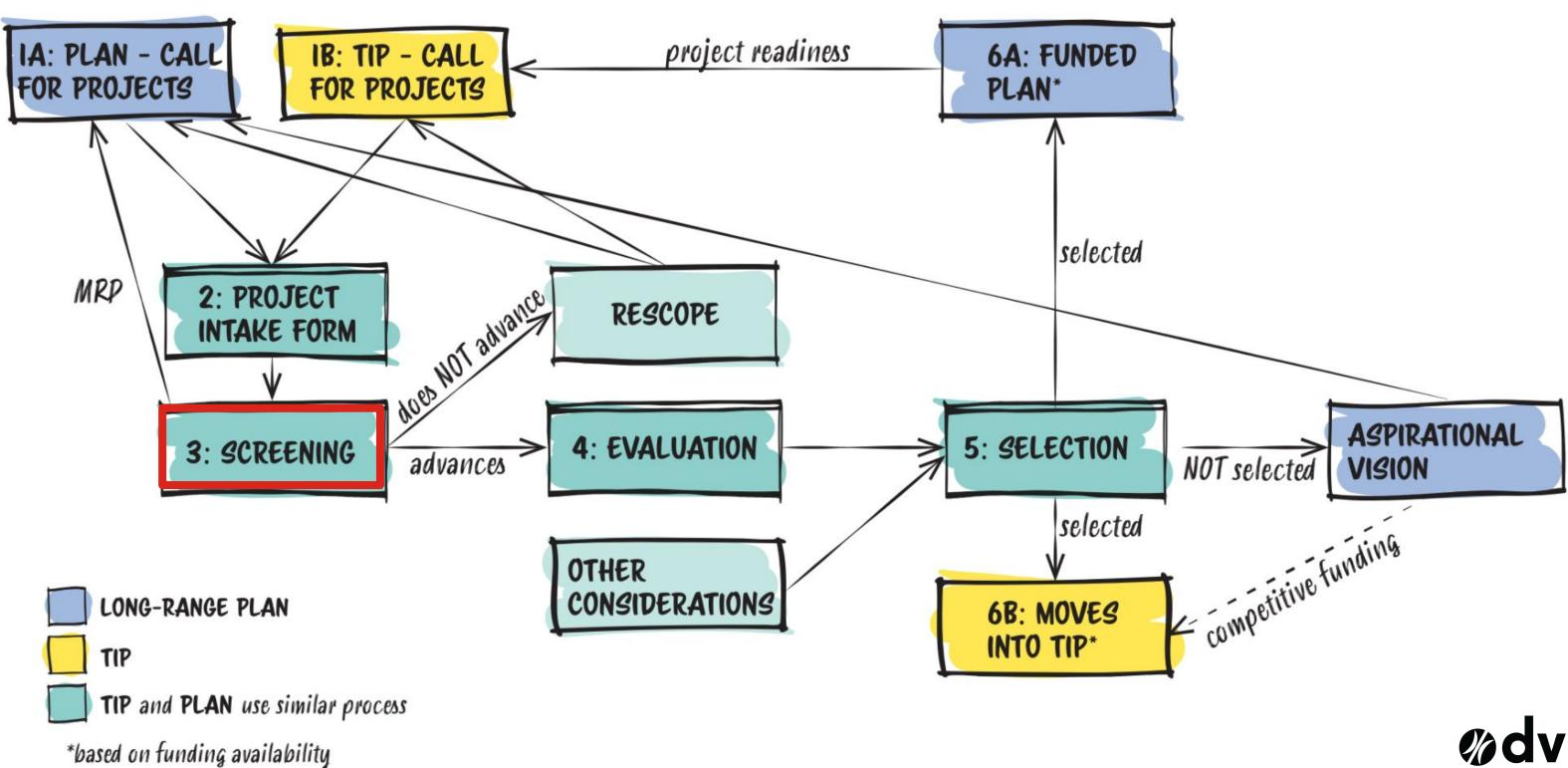


How Are They Chosen? project readiness IA: PLAN - CALL IB: TIP - CALL 6A: FUNDED FOR PROJECTS FOR PROJECTS PLAN* selected MRP 2: PROJECT Aces HOT advance RESCOPE INTAKE FORM ASPIRATIONAL 5: SELECTION 4: EVALUATION 3: SCREENING advances NOT selected VISION selected competitive funding OTHER CONSIDERATIONS LONG-RANGE PLAN 6B: MOVES INTO TIP* TIP TIP and PLAN use similar process **%dvrpc**

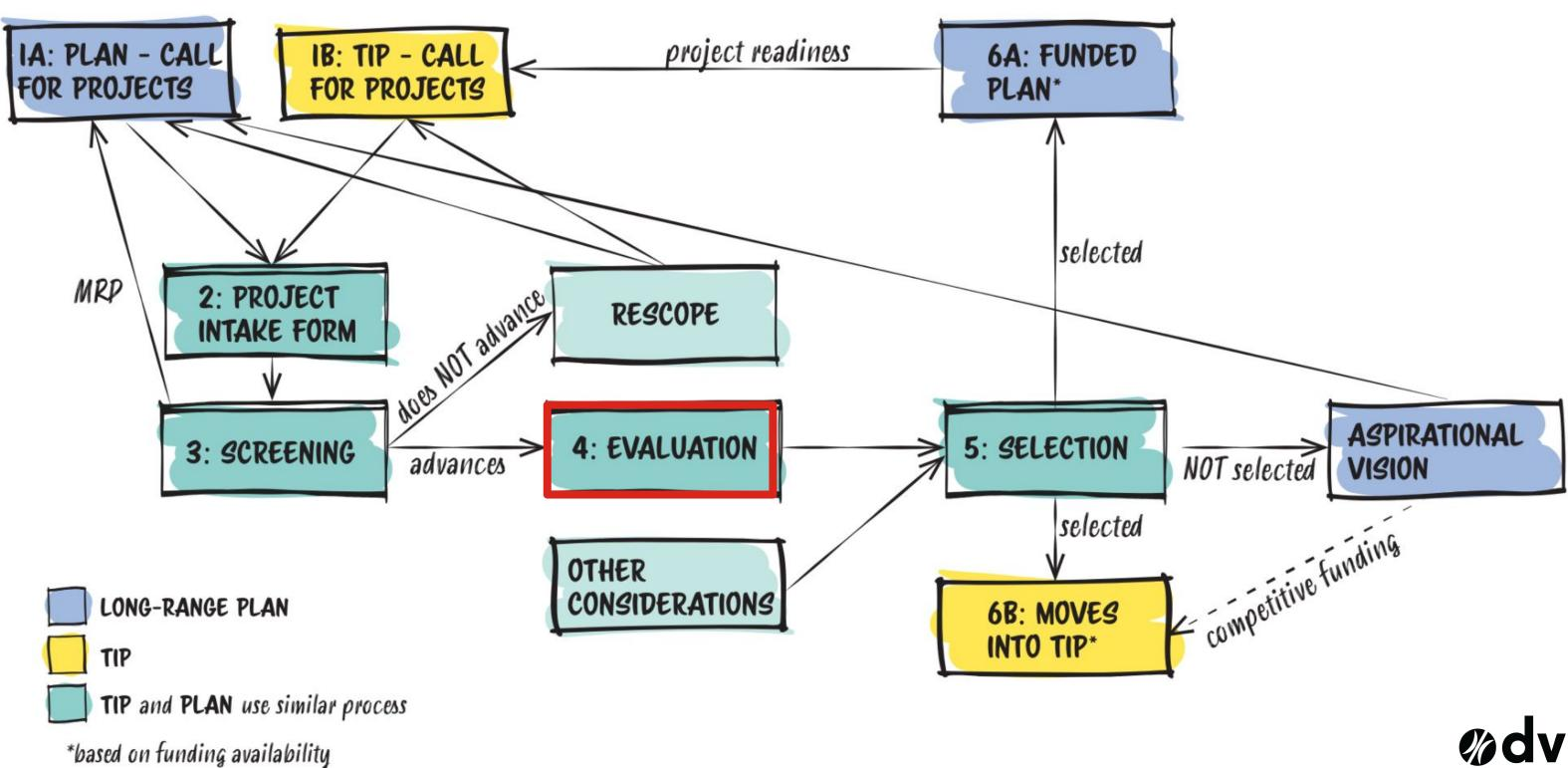
*based on funding availability



%dvrpc

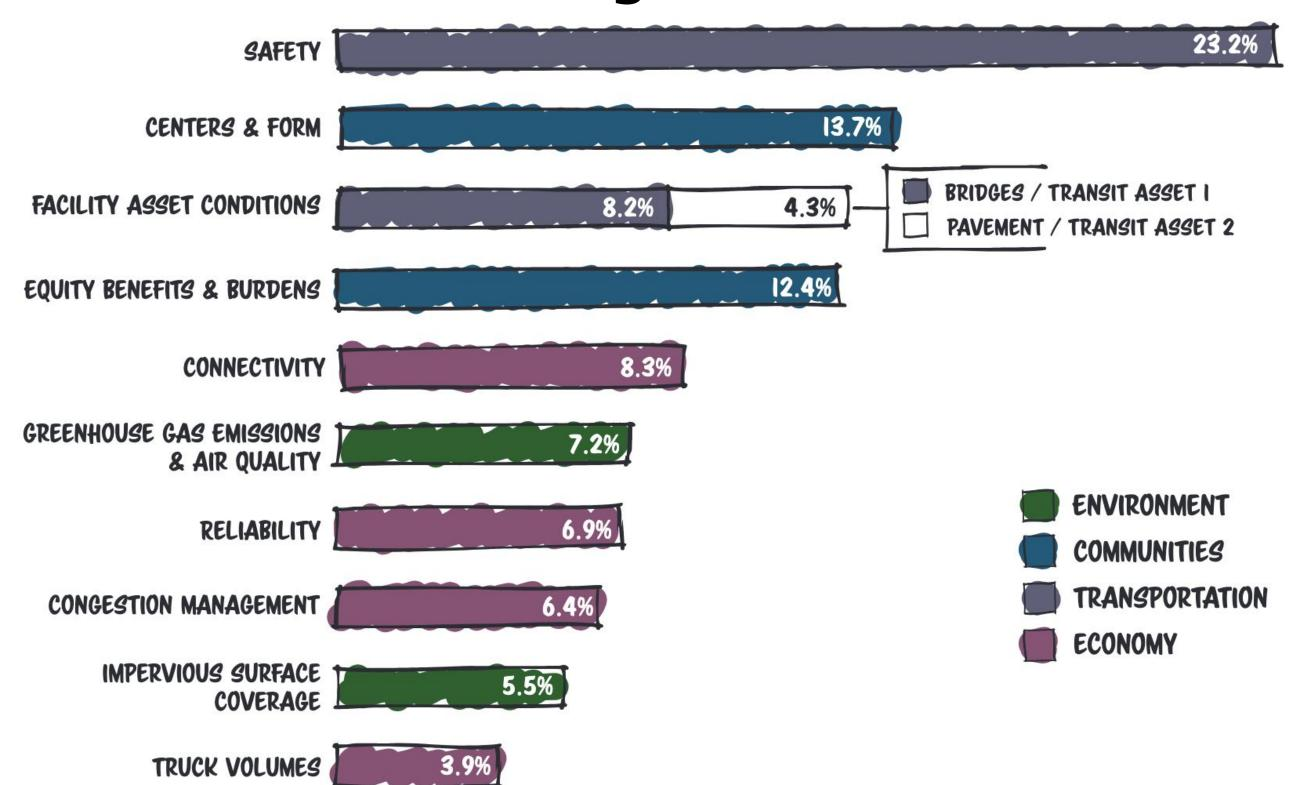


%dvrpc



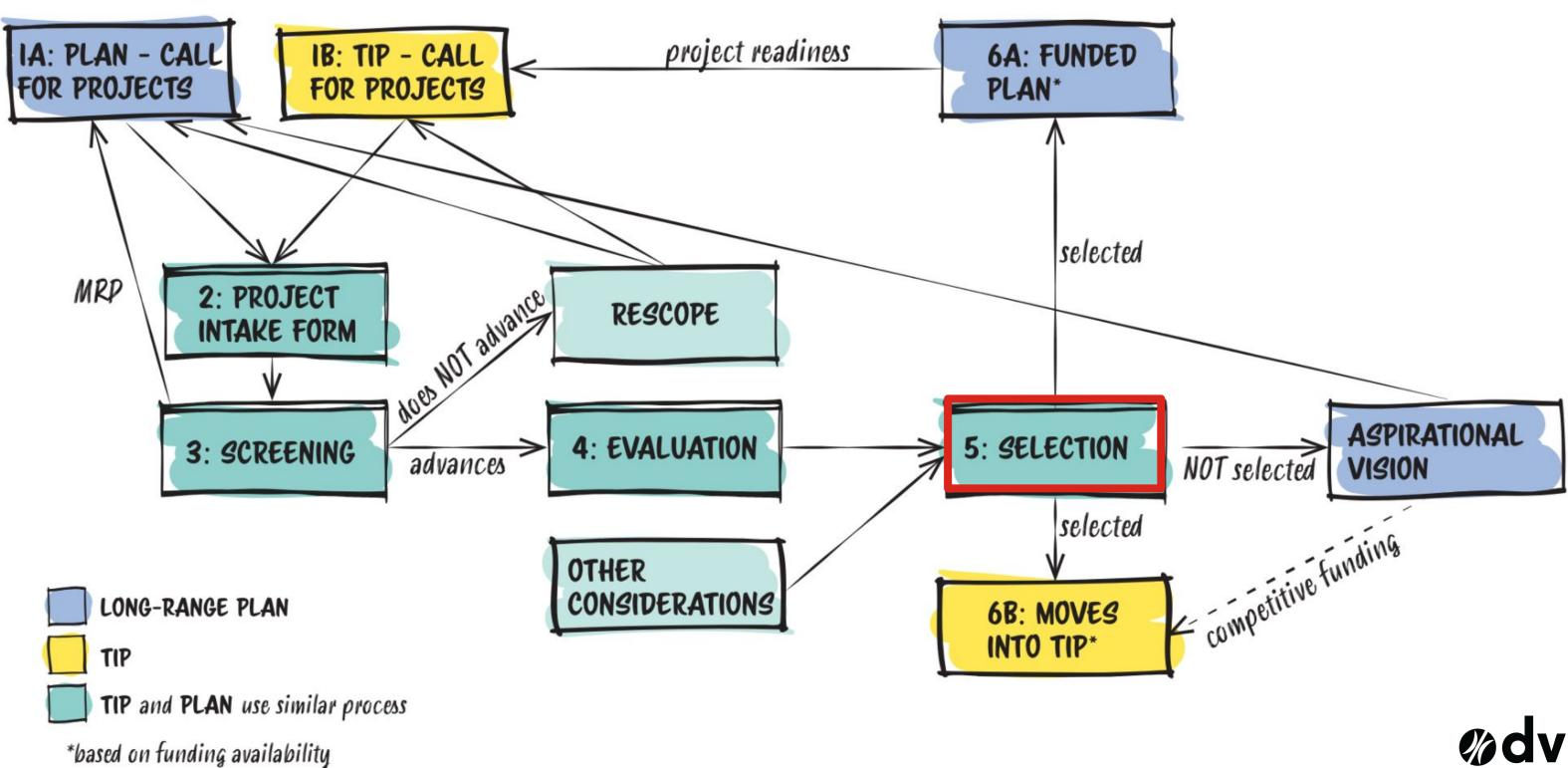
%dvrpc

Plan-TIP Project Evaluation





How Are They Chosen?



ødvrpc

Project Considerations



- Consistency with Long-Range Plan (LRP) goals/financial policy and federal performance measures
- Funding source availability and eligibility
- TIP financial capacity to add the project
- Project impact on regional mobility and accessibility
- Project schedule and progression
- How critical is the need v. other needs?
- County or State DOT **priority** v. existing TIP projects and other new candidate projects
- Assessment of local commitments and opposition
- Geographic equity of selected projects



The Project Delivery Process

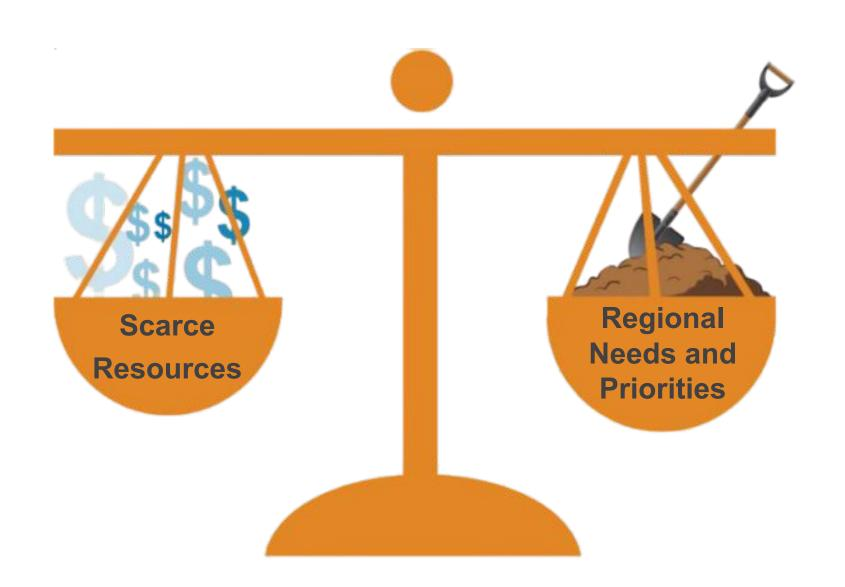


Post-TIP:

- Advertise
- Bid
- Select
- Start
- Close-out



Regional Consensus is Crucial. So is Your Feedback!





Part 2: How to Craft an Effective Public Comment



Deciding to Comment



- Stay informed about the upcoming public comment period.
- Read TIP project descriptions what is the project type? intended outcomes?
- Types of comments to provide, for example:
 - Comment/support/opposition specific to a project
 - Comment/question about the TIP development process
 - Questions about a project/program
 - Feedback on documents, webpage, web map





Use Prompts as Guidance



- Given financial constraints, is this region investing money in the right types of projects?
- Are we focusing on projects that align with long range plan goals? Are we rebuilding and reinvesting in our railways and public transit infrastructure?
- Is the current transportation project development process effective?
- Does the Draft TIP contain the appropriate mix of projects?
- Are the Draft TIP and STIP documents easy to use?
- Are we meeting the needs of the region?







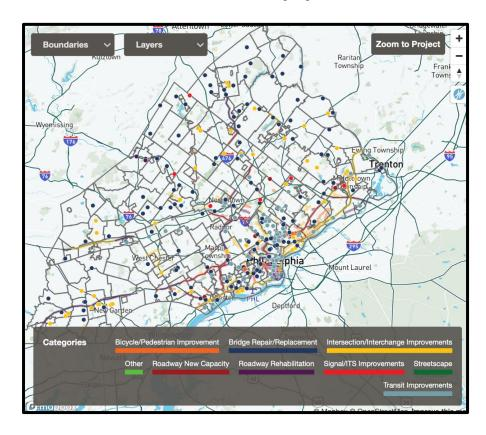


- Be concise. There is no minimum or maximum length for a comment to be effective.
- Try to address trade-offs and opposing views.
- If you disagree with a project, suggest an alternative and include an explanation and/or analysis of how your alternative might meet the same objective or be more effective.
- Support your claims with sound reasoning, documented evidence, and/or how your community will be impacted.
- Identify relevant personal or professional experience/ credentials that may distinguish your comment from others.



Submitting Your Comment(s) During the Public Comment Period

Web App




www.dvrpc.org/TIP

Email



tip@dvrpc.org

Traditional Mail



Address letters to:
TIP COMMENTS
OFFICE OF COMMUNICATIONS AND ENGAGEMENT
DELAWARE VALLEY REGIONAL PLANNING COMMISSION
190 N. INDEPENDENCE MALL WEST, 8TH FLOOR

PHILADELPHIA, PA 19106-1520

Odvrpc

Attend a Public Comment Meeting



- During the public comment period attend a public comment meeting to share comments live with DVRPC staff
- Dates for the NJ TIP Update public comment to be announced
- Public comment period & public comment meeting held this summer



Feedback After the TIP is Adopted


- Provide your feedback on monthly changes to the TIP, or "TIP actions"
 - Ask questions or provide comments about the action, project, funding, program, etc.
 - Share support or lack of support for action, etc.
- Statewide Public Comment Period open until April 30, 2025.
 - https://talkpatransportation.com/
- TIP website: www.dvrpc.org/TIP





Key Public Comment Dates

- NJ TIP Public Comment Period
 - Opens
 - Closes
- NJ TIP Public Meetings
 - ONLINE -
 - IN PERSON/HYBRID -







Thank you!

Alyson Dressman

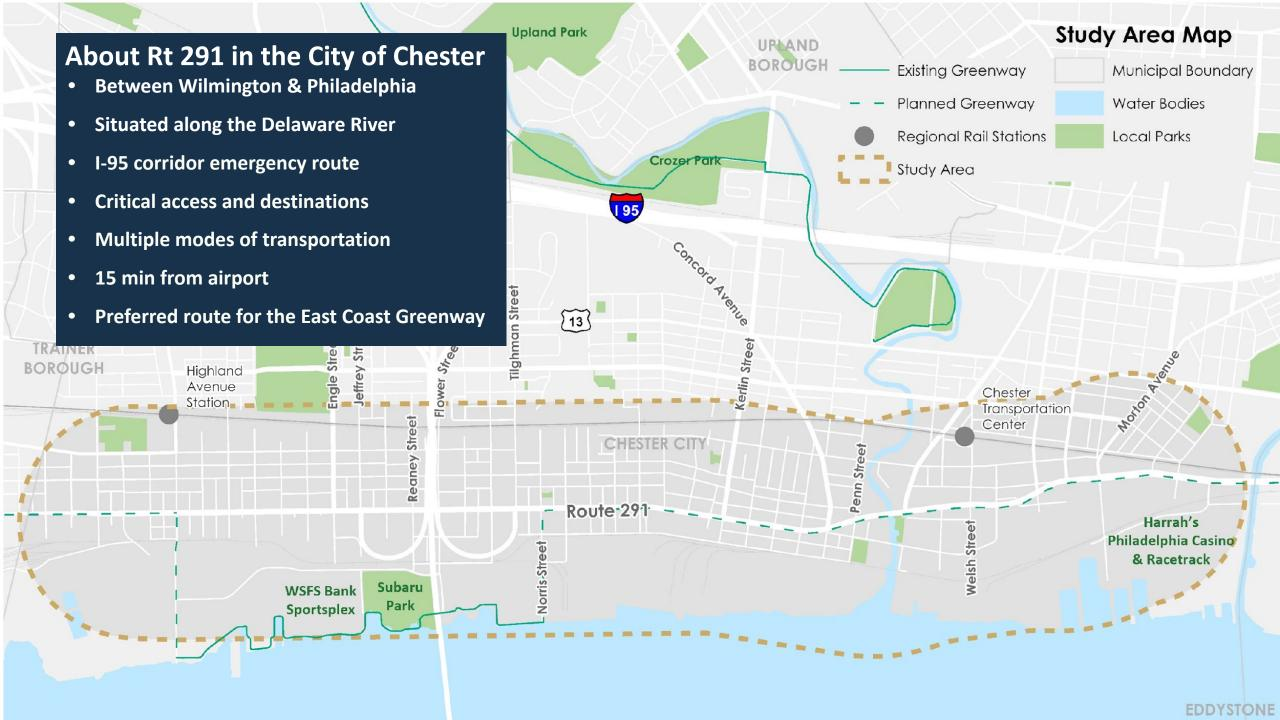
Senior Planner
Office of Capital Programs & Project Development
adressman@dvrpc.org



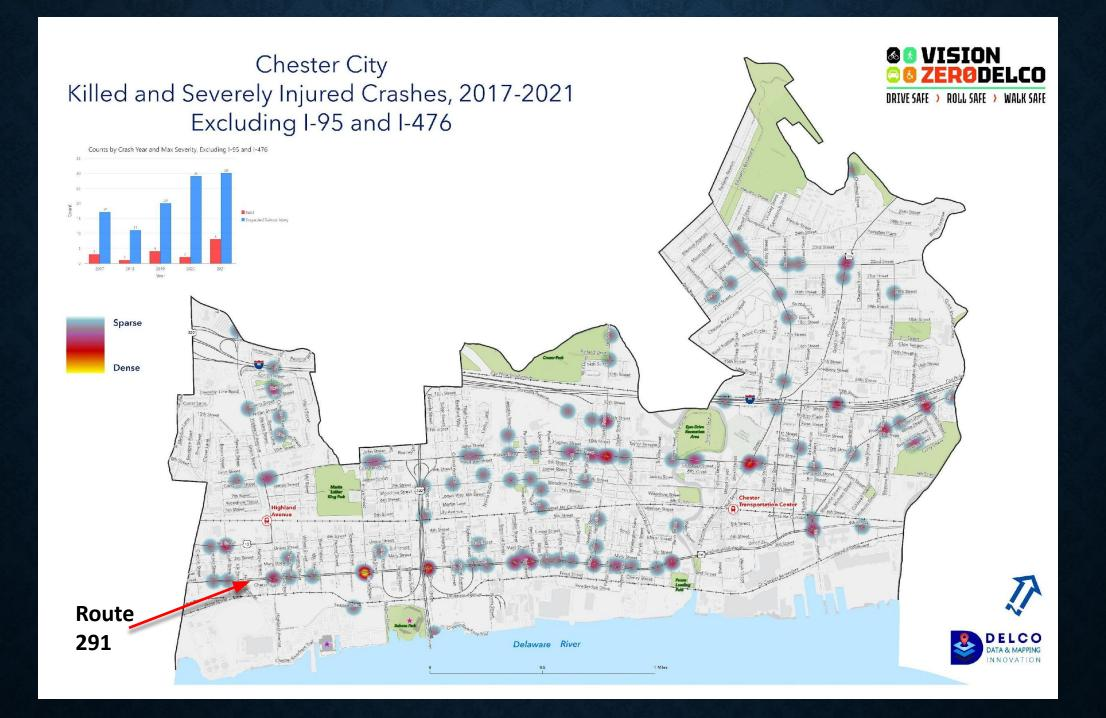
@dvrpc

Slides credit: slidescarnival and pexels







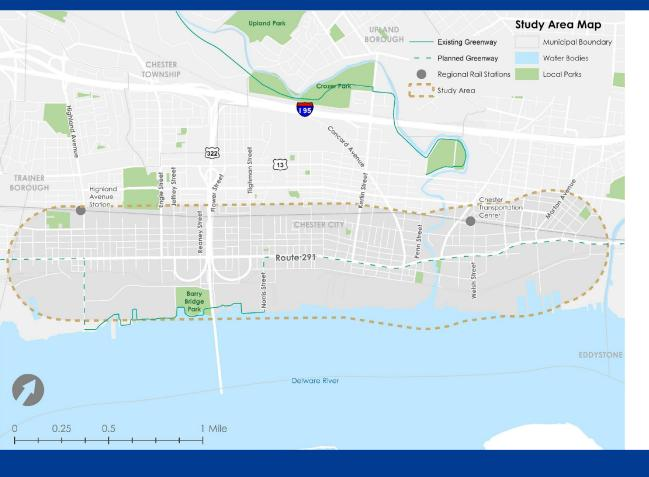


TCDI Study

Transportation & Community Development Initiative

This study will assess the **feasibility of a road diet** and **multimodal safety improvements** along Route 291 from Irving Street to Ridley Creek.

It will also make recommendations for the **dedicated East Coast Greenway facility** through Chester City and Ridley Township.



Study Objectives:



Improve Safety For All



Create Connections for Walking & Biking



Optimize Roadway Operations



Balance Residential and Industrial Needs



Plan for Implementation

MEANINGFUL PARTNERSHIPS

Steering Committee

City of Chester

Delaware County Planning Dept

PennDOT

DVRPC

Riverfront Alliance

East Coast Greenway

Pennsylvania Environmental Council

Bicycle Coalition

Subaru Park

Laborers Local 413

Omega Psi Phi Fraternity

Elected Officials

Delaware County Council

State Senator John Kane

State Representative Carol Kazeem

Mayor Stefan Roots

Congresswoman Mary Gay Scanlon

Senator John Fetterman

The Community

Listening Session

Online comment map

Online webpage

Public workshop

Online and in-person survey

Chester Riverfest

Food Truck Festival

Door knocking

Chester Bicycle Rodeo

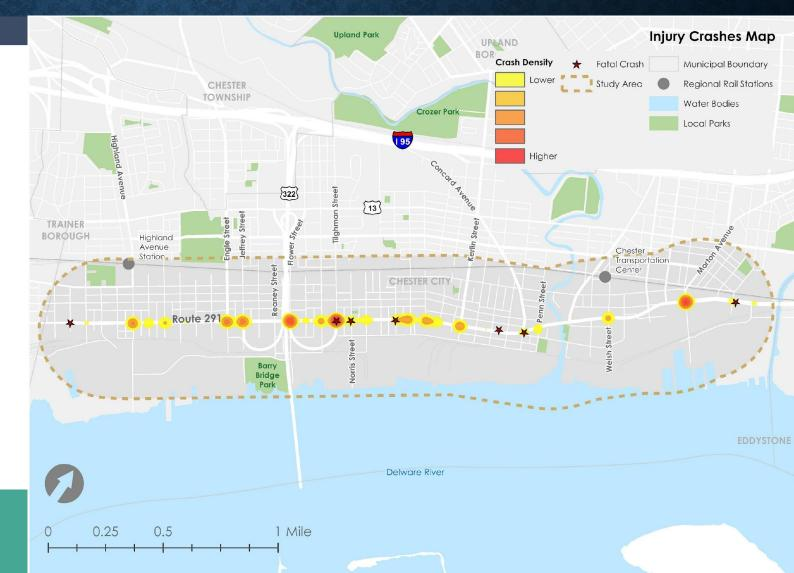
Local businesses



Crash Story



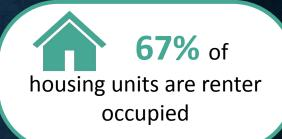
Total Crashes Along this Section of Route 291 From 2017 to 2021



The Story of Burden

Burden Impact Metrics: Climate and Economic Justice Screening Tool	
Metric	Percentile
Low median income	94
Poverty	96
Diesel particulate matter exposure	75
Proximity to superfund sites	97
Proximity to hazardouse waste facilities	89
Proximity to risk management plan facilities	97
Housing cost	94
Lack of green space	56
Lack of indoor plumbing	93
Lead paint	89
Asthma	97
Diabetes	95
Life expectancy	98
PM2.5 in the air	79





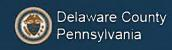




Data is for Route 291 census tract: 42045410700

The Community Stories

Improving Safety on Route 291 Delaware County, PA



Please provide any feedback, comments, or questions you have on improving safety on Route 291.

I think traffic signals should be installed every few Blocks in Chester, PA. I have witnessed a dead person laying on the Street from getting hit on his motorcycle, a birthday present his grandma gave him a few days prion and having to pray for his grand father because he's crying in my arms. I saw my family almost die in front of me in 2007 when I was just 13 years old when a driver sumped the curse curb. What Squed it was my cousin taking? Seconds to hing my grand mother before the rest of my sample of april y left during a visit tox Christmas. I realize this is a predominately Black community and not much care is taken in consideration, but this is a community where may man grew. 40! Care for the people

Improving Safety on Route 291 Delaware County, PA



The traffic light @ 2nd & Flower Sts. needs to be adjusted. The traffic on Flower St. (trucks) get back up to 3rd + Flower Streets. Blocking that intersection with trucks, cars-work, school, residents The trucks turn onto 3rd to come out Horse trailers pulled by 6 wheels
Reaney, Edward, Sts., turn@ stop sign onto 2916 continue south bound.

Put traffic light at 2nd+ Jeffery St. Change Flashing light to traffic light two deaths @ this intersection (May 2022).

Improving Safety on Route 291 Delaware County, PA



lease provide any feedback, comments, or questions you have on improving safety on Route 291.

My Name is Typera Beautord. I Am the daughter of the late Tyrine Bowland who passed away on his Protos cycle 2009 May 19th I have the infortunate privilegy of sacing his crash site imprint on the hige Pole by horahs casino. Plause make Dall safe for all whose on those roads !!

Improving Safety on Route 291 Delaware County, PA



Please provide any feedback, comments, or questions you have on improving safety on Route 291.

I am from Chiller and original 2nd 37144. I am concerned about salony for Kids Utc Crossing the street.

Maybe build a drive in movie rear Soccer stadium or Disconted funcertor For Keds Family Low - Ind

CLEARLY DEFINE THE PROBLEM

What we heard

Reduce Manage Reduce Speeds Congestion Confusion Celebrate Fliminate Crashes Chester

Concerns & Safety Issues

- High speeds
- History of severe crashes after roadway widening
- Heavy truck traffic
- Wide straight road with few traffic signals
- Limited pedestrian crossings
- Lack of greenery and sense of place
- Mix of uses- residential, commercial, industrial

PRESENT WORKABLE SOLUTIONS

Proven Safety Countermeasures Toolkit





























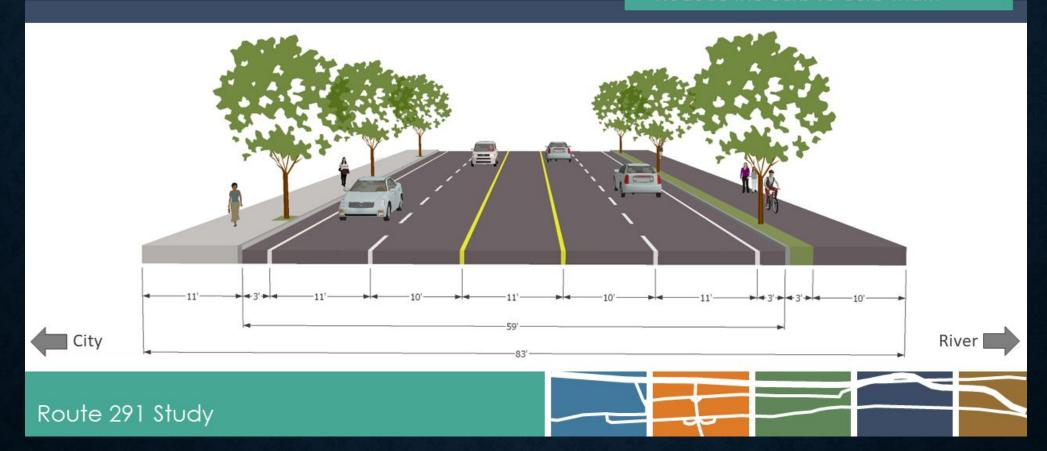


- **Road Diet**
- Safety Improvements, including proven pedestrian and bicyclist safety countermeasures
- **East Coast Greenway**
- Greenscaping, stormwater infrastructure, lighting, wayfinding, transit amenities

Safety Solutions

Alternative A

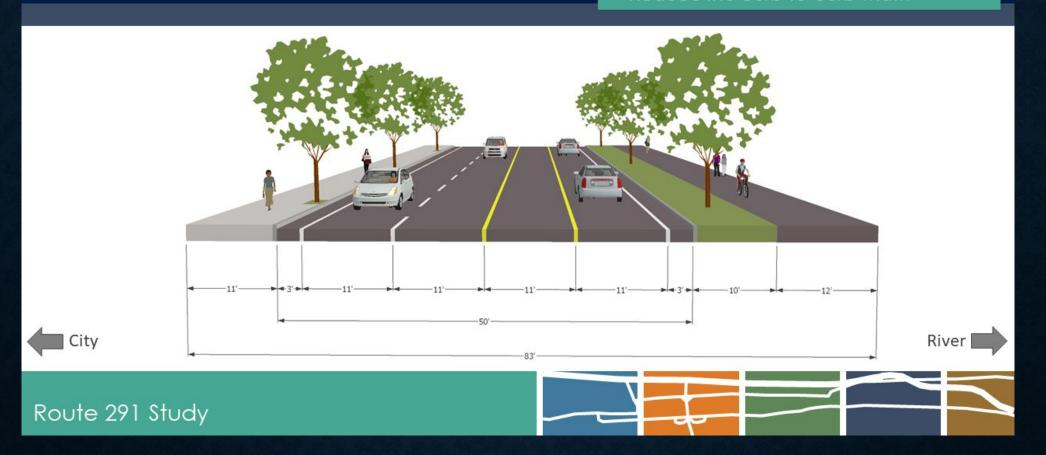
- · Maintains 5 lanes of traffic
- Includes safety improvements
- Shared use path
- Eliminate the on-street parking lane
- Reduce the curb-to-curb width



Safety Solutions

Alternative B2

- Hybrid 5-lanes, 3-lanes, 4-lanes
- Includes safety improvements
- Shared use path (or separate bike path)
- Maintain some on-street parking
- Reduce the curb-to-curb width



Safety Solutions: The Data



5 Lanes, No Safety
Improvements

58 Predicted Crashes

40 Severe Crashes

18 PDO

Alternative A –

58 Predicted Crashes

18 PDO

18 PDO

18 PDO

18 PDO

Alternative B -

Keep 5 Lanes, Make

Safety Improvements

Reduce to 3 Lanes, Make Safety Improvements 24 Predicted Crashes
15 Severe 9 PDO

34 Predicted Crashes

24 Severe Crashes

Reduces potential severe crashes by 40%

Reduces potential severe crashes by 63%


10 PDO

Reduce Fatal & Serious Injury Crashes

Reduce All Crashes



Severe Crash = Fatal & Serious Injury
PDO = Property Damage Only Crashes
Predicted Crashes per Year



PURSUE FUNDING & SUPPORT

- Applied for a Reconnecting Communities Grant
- Continued to lobby
- Partnership with DVRPC and PennDOT
- Developed Regional Support
- Cultivated additional support and stakeholders (25 Letters of support)
- Submitted project to the TIP
- Continued to tell the story



U.S. Department of Transportation

1200 New Jersey Avenue SE Washington, DC 20590

Reconnecting Communities and Neighborhoods Grant Program

Project Name: Redesigning Route 291: Safety, Equity, and Connection

Applicant: Delaware County, PA Award Amount: \$2,500,000.00

Program: Neighborhood Access and Equity
Estimated Total Project Costs: \$2,500,000.00

Project Description: Delaware County in partnership with the Pennsylvania Department of Transportation (PennDOT) to complete preliminary engineering and final design for a "Road Diet," traffic calming and the East Coast Greenway project along State Route 291 in the City of Chester.

Congratulations! The U.S. Department of Transportation (USDOT) selects the above project to receive a Fiscal Year 2023 Reconnecting Communities and Neighborhoods (RCN) Program grant.

Importantly, projects receiving RCN grant funding cannot be used for additional through travel lanes for single-occupant passenger vehicles or highway expansion.

The USDOT Operating Administration overseeing your project will be contacting you soon with next steps, including execution of a grant agreement. You will also receive a follow up invitation to attend a webinar to welcome you to this grant program and provide an overview of next steps and an opportunity for discussion.

This letter DOES NOT authorize the applicant to incur costs to carry out the project. The execution of the grant agreement will obligate RCN grant funding, making it available to reimburse eligible expenses for the awarded project. Unless authorized by USDOT in writing, any costs incurred prior to that obligation of funds for a project (i.e., "pre-award costs") are ineligible for reimbursement and may be ineligible to count towards non-Federal match requirements. This letter DOES NOT authorize pre-award costs to be eligible.

If you have any questions about this award, please contact the RCN Grants Team at ReconnectingCommunities@dot.gov

Sincerely,

John Augustine

John F. Augstra

Grant-Worthy Story

KEY TAKE AWAYS



MEANINGFUL PARTNERSHIPS



CRAFT A COMPELLING COMMUNITY STORY



CLEARLY DEFINE THE PROBLEM



PRESENT WORKABLE SOLUTIONS



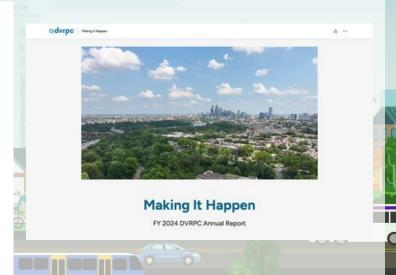
PURSUE FUNDING



Recent DVRPC Publications


Each fiscal year, DVRPC is responsible for issuing an annual report that summarizes the programs and projects that comprise the annual planning work program.

The FY 2024 Annual Report features highlights of the Commission's many programs, a message from the Executive Director and Board Chair, a listing of Board members and committees, and a financial summary.



Recent DVRPC Publications

The FY2026 DVRPC Unified Planning Work Program outlines all of the federally-funded transportation and regional planning projects and other planning projects administered by DVRPC slated for the nine-county region from July 1, 2025, to June 30, 2026.



Learn more at www.dvrpc.org/products/

Recent DVRPC Publications

The Equity Through Access (ETA) project is DVRPC's update of the region's Coordinated Human Services Transportation Plan (CHSTP).

ETA seeks to improve economic and social opportunity in the region by expanding access to essential services for vulnerable populations



Upcoming DVRPC Meetings

- Board and Executive Committee Meeting March 27th
- Regional Technical Committee (RTC) Meeting April 8th
- PPTF Vision Zero Roundtable with the Clty of Philadelphia April 22nd
- New Jersey Sustainability Summit May 9th



Upcoming Partner Events

New Jersey Sustainability Summit - May 9th

2025 NEW JERSEY





MAY 9, 2025 9:00 AM-4:00 PM BELL WORKS, HOLMDEL, NJ





STAY IN TOUCH WITH DVRPC!

- ✓ Sign up for our monthly newsletter
- ✓ Check out our event calendar
- ✓ Apply to become a PPTF member
- ✓ Connect with us on social media



