



Bucks

Montgomery

Environmental Justice and New Directions in Public Outreach in the Greater Philadelphia Region

Mercer

Jane Meconi, AICP, Public Involvement Manager, DVRPC Meghan Weir, Transportation Planner, DVRPC

DVRPC Environmental Justice (EJ) & Public Participation

As the federally designated Metropolitan Planning Organization (MPO) for the Greater Philadelphia region, DVRPC follows federal mandates regarding Title VI, EJ, and Public Participation.

- Implement Title VI of the Civil Rights Act of 1964 by assuring that all residents of Greater Philadelphia are represented fairly and not discriminated against in the transportation planning and capital investment process.
- Assure that EJ, as outlined by the 1994 President's Executive Order, is integrated into DVRPC's planning and outreach practices.
- Public Participation mandates as per SAFETEA-LU include:
 - Adequate public notice of activities and comment periods; convenient and accessible public meetings;
 - Timely notice and reasonable access to information, including via internet;
 - Employment of visualization techniques;
 - Solicitation and consideration of the needs of the traditionally underserved.





Perspective

DVRPC believes that EJ should be inherent to all work completed by the Commission and should be incorporated into all of DVRPC's programs, plans, and public participation activities.

An affirmative and proactive approach and implementation strategy can yield a more inclusionary and participatory regional planning process.







ødvrpc

Environmental Justice and MPOs

EJ requires MPOs to:

- Examine the allocation of benefits and burdens, currently and in the planned future;
- Ensure that minority and low-income communities are treated equitably in the provision of transportation services and projects, and

 Provide ample opportunity for full participation for minority and lowincome communities to advise the MPO during its planning and decision-making process.

How?

- Regional demographics
- DVRPC policies, plans and programs
- Public participation and outreach

DVRPC's Approach

Quantitative:

- Regional Thresholds for Defined Groups (2000 Census Information by Census Tract/MCD)
- Eight Degrees of Disadvantage
- GIS Overlays and Interpretation

Qualitative:

- Public participation and outreach
- Study Advisory Committee and Stakeholder Outreach
- Field Work

Actions:

Incorporate planning recommendations that would positively impact the EJ communities identified;

- Mitigate potential adverse impacts
- Inform public outreach strategy to fit the needs of residents

DVRPC Degrees of Disadvantage Methodology

Map Concentrations of Following Groups Based on Regional Thresholds (in 2000)


Minority (Non-Hispanic) Population (25%) Car Less Households (16%) Low-Income Persons by Household (11%) Physically Disabled (8%) Female Head of Household with Child (7%) Elderly, 75 and Older (7%) Hispanic Population (5%) Limited English Proficiency (2%)

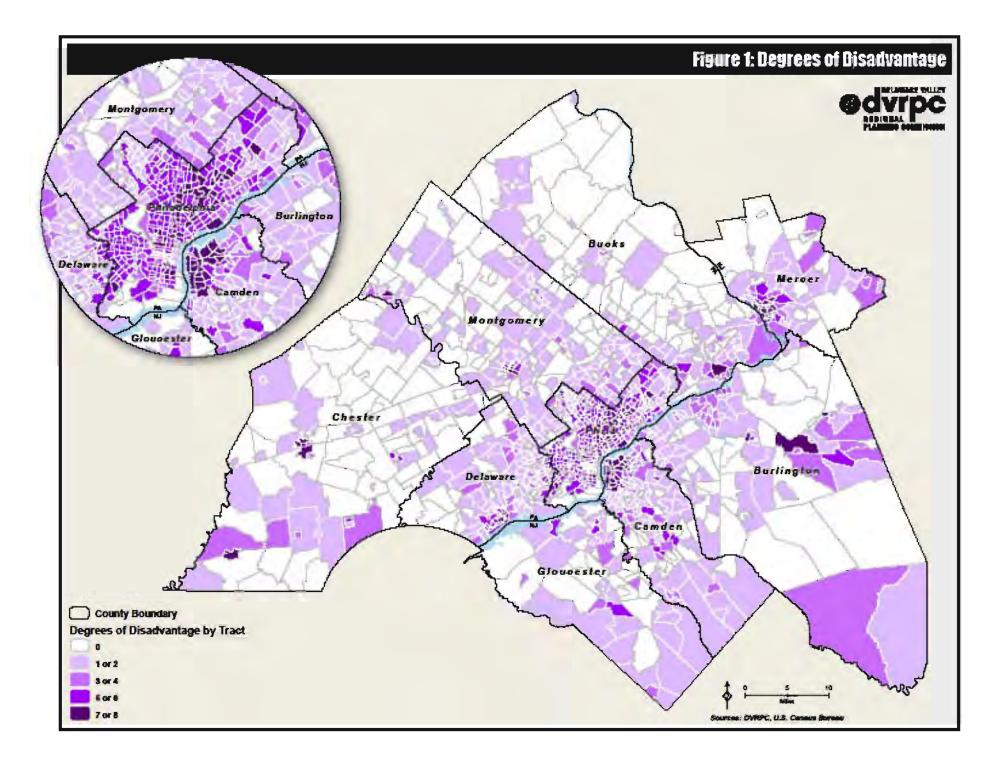
Combine Factors to Determine

Highly Disadvantaged Census Tracts (5 to 8 factors)

Less Disadvantaged Census Tracts (1 to 4 factors)

No Degrees of Disadvantage (0 factors)





EJ Analysis

Identify study area census tracts

Regional map utilized for Long-Range Plan and TIP

Determine underserved populations

 The EJ DOD methodology is an integral tool that can be used to understand study area demographics. Along with windshield surveys and stakeholder outreach, other qualitative and quantitative methods may be used to identify EJ issues in a study area.

Define potential remediation strategies

- Promote recommendations that would positively impact the EJ communities identified.
- Ensure that recommendations made in the project or study do not adversely impact EJ communities and/or ensure that the benefits and burdens of a specific recommendation are equitably distributed.

ødvrpc

 Be aware that a neutral policy or practice may have a disparate impact on protected groups.

EJ & Smart Growth in DVRPC Plans and Programs

Connections– The Regional Plan for a Sustainable Future contains goals and recommendations that positively impact EJ communities, such as:

- Food systems planning
- Investing in the region's centers and older suburbs
- Promoting affordable and accessible housing
- Economic and workforce development
- Maintaining the region's transportation infrastructure for all users

The work undertaken by DVRPC inherently includes opportunities for EJ considerations and to promote an open public participation process:

- Coordinated Human Services Transportation Plan
- Air Quality Partnership
- Transportation and Community Development Initiative (TCDI)

Public Participation Philosophy

•Public Participation consists of three related, and often overlapping, processes: information dissemination, consultation, and participation.

•Participation and involvement should be early, often, and ongoing

•At DVRPC, we believe that planning must be done with the public, and we are committed to understanding and planning for the diverse needs of all residents of the Greater Philadelphia region.

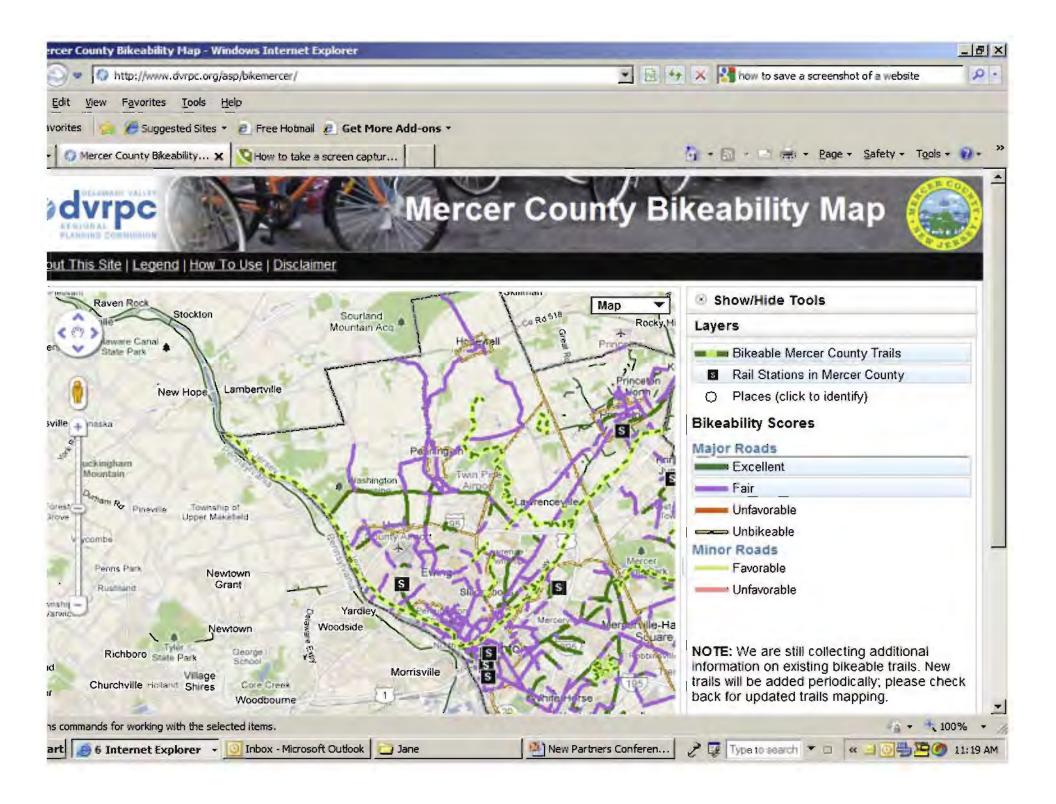


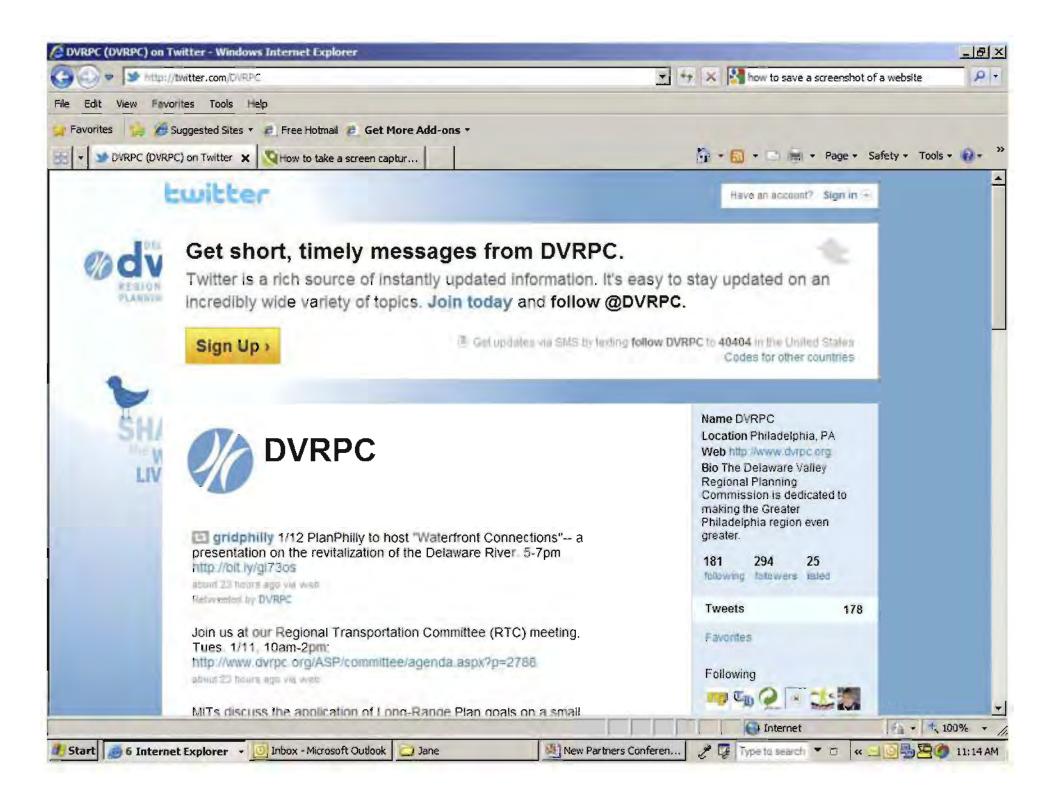
dvrpc REGIONAL iren





@dvrpc







- GIS Intern
- Energy & Climate Change Initiatives
- Marketing

CATEGORIES : INTERNSHIP OPPORTUNITIES LODGETO THE POOT 🖂



OB OPPORTUNITY: Weavers Way Co-Op

STED BY DVRPC REGIONAL STUDENT FORUM ON MONDAY, DECEMBER 27, 2010 | 0 COMMENTS

SA Farm Education Coordinator, Weavers Way Farms

sition: Henry Got Crops! CSA Farm Education Coordinator

items remaining) Downloading nich ire http://1.bn.blogsnot.com/ 7Kvn10gV1KO/TPgR0M3L12gT/AAAAAAAAAAAACw/smck

D Internet

Blog Archive

▼ 12/26-01/02 (5)

CONNECTION

Spring Internship STILL available at DVPRC

JOB OPPORTUNITY: Weavers Way Co-Op

Green Job Training from the URBAN TREE

► 2011 (3)

¥ 2010 (52)

Ongoing Initiatives and New Directions

Evaluate and update the Degrees of Disadvantage Methodology

- Update census data
- Expand Online Interactive Mapping Tool

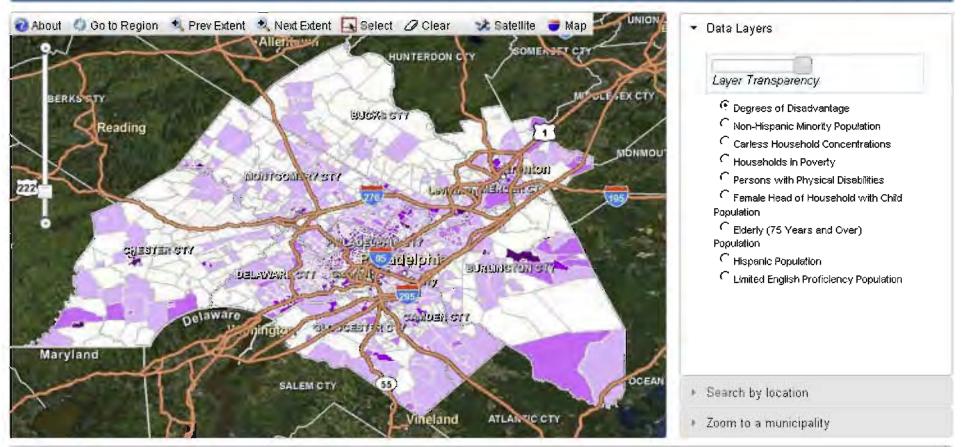
Environmental Justice Work Group

Accessibility and Mobility Report

Explore the relationship between land use planning, transportation, public health, and EJ

Odvrpc Environmental Justice

(BETA map viewer)



Census Tract = 2000 Pop. DOD NHP NHP% CH CH% Pov Pov% Pdis Pdis% FHHwC FHHwC% His His% Eld75 Eld75% LEP																	
	LEP%	LEP	El:075%	Eld75	His%	FHHWC% His	FHHwC	Pdis%	Pdis	Pov%	Pov	CH%	СН	NHP%	NHP	2000 Pop. DOD	ensus Tract =



Thank you!

Mercer

Bucks

Philadelphia

Gloucester

Montgomery

Delaware

Jane Meconi 215-238-2871 jmeconi@dvrpc.org

Meghan Weir 215-238-2832 mweir@dvrpc.org