

Connections 2050

PLAN for GREATER PHILADELPHIA

PPTF | March 1, 2022



DVRPC Long-Range Planning (LRP) PCPC Comprehensive Planning How We Work Together Current and Upcoming DVRPC LRP Efforts





TRANSPORTATION Connects Us





















2050 Scenarios

Dispatches from Alternate Futures: Exploratory Scena Philadelphia is the result of the second exploratory sc for the Greater Philadelphia region and is a key step in develop the Connections 2050 Long-Range Plan for G Policymakers and public- and private-sector leaders (and the forthcoming Long-Range Plan to make infor that help guide the region toward more preferable of Plan's vision.

For **Connections 2050** products as the Plan is devel please visit: www.dvrpc.org/LongRangePlan

@dvrpc

190 N Independence Mall West 8th Floor Philadelphia, PA 19106-1520 215.592.1800 | fax: 215.592.912 www.dvrpc.org Connect With Us!

FUTURESGROUP

DELAYED

to a more just and

TECHNOLOGY

DRIVER'S SEAT

INCLUSIVE TECH

lerges through

A world overcome by climate change and economic slowdown

DISPATCH **ALTERN** FIITURES EXPECTATIONS PEOPLE POWER IN THIS ISSUE COVID-19 BREAKING NEWS See pages 26, 40, 54, and 68

2050

EXPLORATORY SCENARIOS FOR GREATER PHILADELPHIA

Preparing **GREATER PHILADELPHIA** for HIGHLY AUTOMATED VEHICLE DEPLOYMENT

Page 38. What's Already Happening in **Greater Philadelphia**

IN THIS ISSUE

Delayed Expectations: Automated vehicle development stalls due to staanant economy.

People Power: Federal government advancing truck platooning, connected vehicles, and automated shuttles.

Tech in the Driver's Seat: Automated vehicles are here. Are we ready?

Inclusive Tech: Open source principles and federal regulations shape automated vehicles.



VISIONING – What We Heard

"Seamless automated private and public transport to provide access from anywhere to anywhere, to both reduce GHG emissions and to improve access to jobs and work for people in underserved neighborhoods."

> "Legalization of multi-family housing in all areas of the region."

"A welcoming community where people from a variety of backgrounds and with a variety of belief systems can live in harmony with mutual respect in an environmentally and economically sustainable way."

"An economy that has a goal of making society better, not individuals wealthier." "Black women have [the] same quality access to jobs, housing, healthcare, and education as white men."

"greater investment in transit and open space."

> All quotes on this page come directly from participants in the Plan's visioning outreach.

ødvrpc



²⁰⁵⁰ Vision for 2050

An **EQUITABLE**, **RESILIENT**, and **SUSTAINABLE** Greater Philadelphia that:

Preserves and restores the natural **ENVIRONMENT**.

Develops inclusive, healthy, and walkable **COMMUNITIES**.

Maintains a safe, multimodal **TRANSPORTATION** network that serves everyone.

Grows an innovative and connected **ECONOMY** with broadly shared prosperity.





PRESERVE and **RESTORE** the **NATURAL ENVIRONMENT**

Protect Open Space

Net Zero Carbon



Build Ecological Communities



Local Food Production



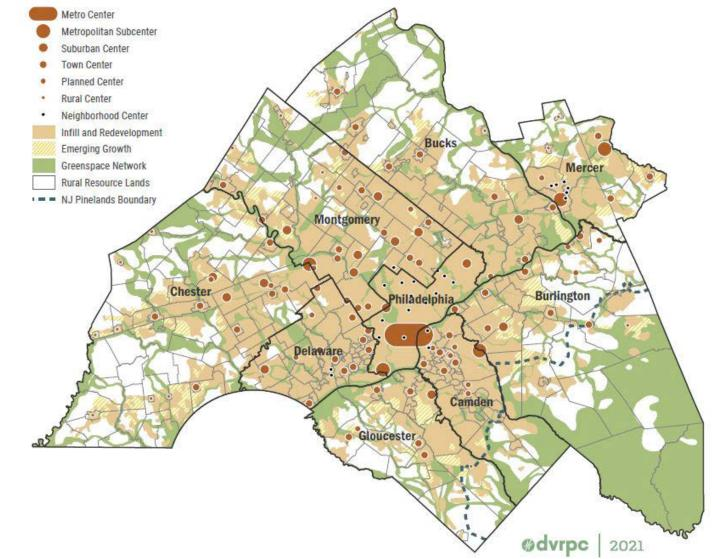
Clean Air & Water



@dvrpc

#1

Preserve Open Space & Focus Growth in Centers



Regional Transportation Vision Compared to Available Funding



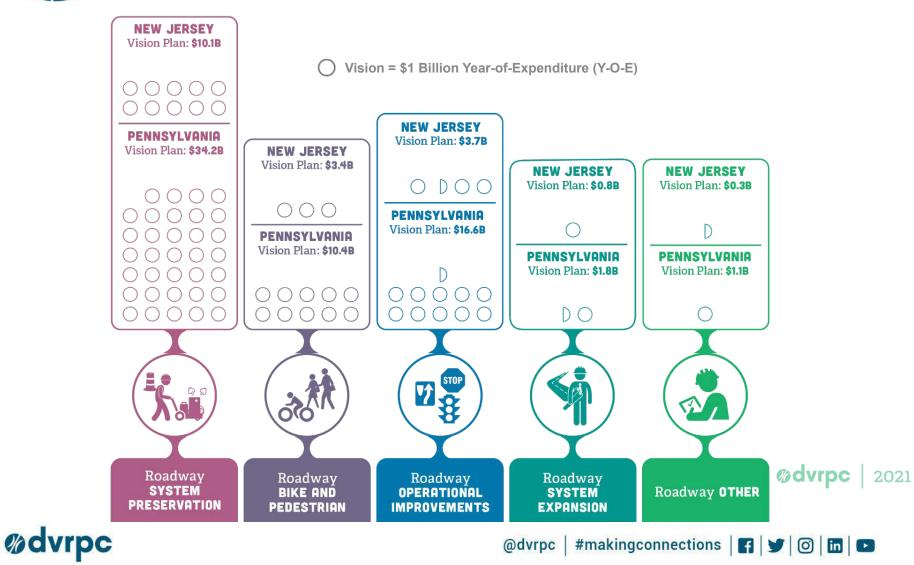


All figures in billions of year-of-expenditure dollars.'

ødvrpc | 2021

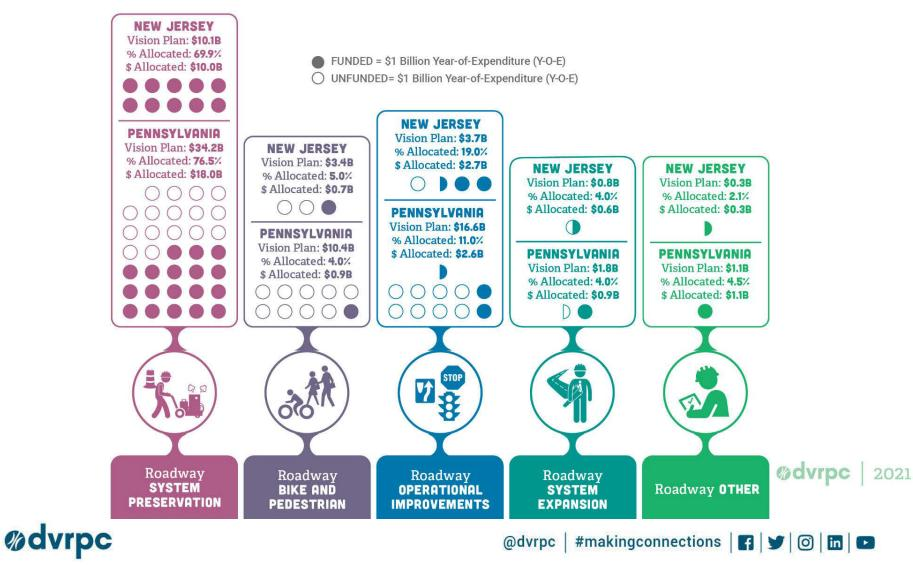
ødvrpc





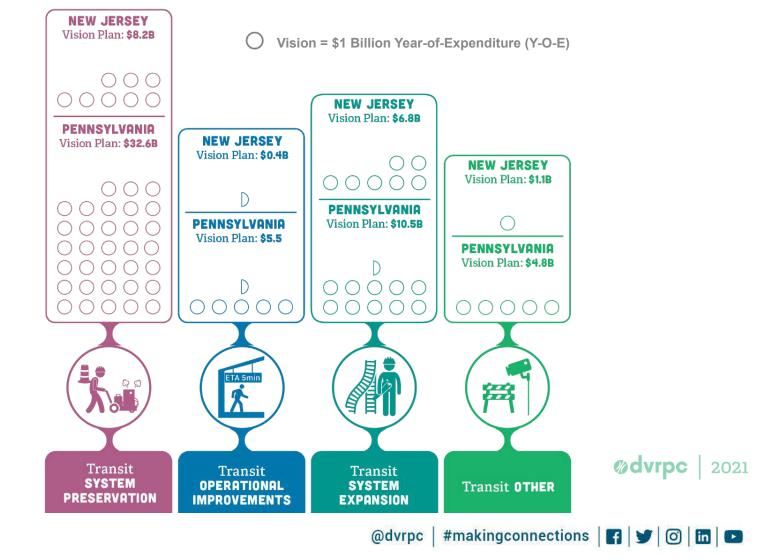
2050

Allocating **Roadway** Funds by Project Category



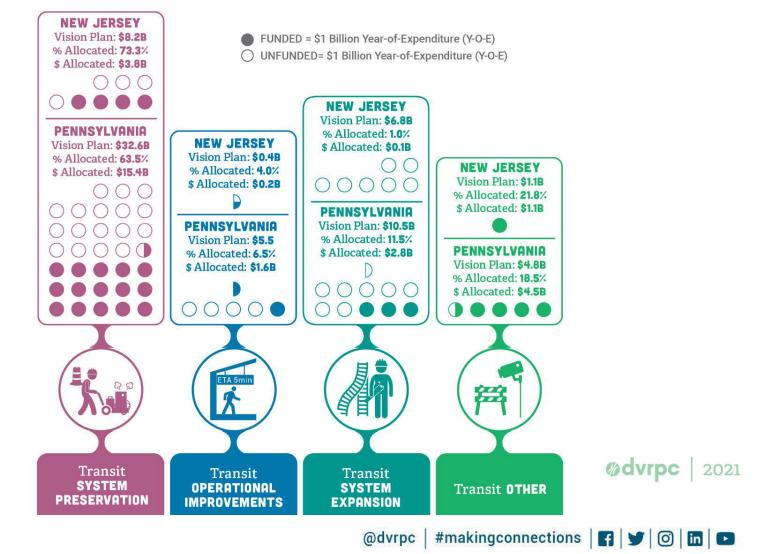


ødvrpc



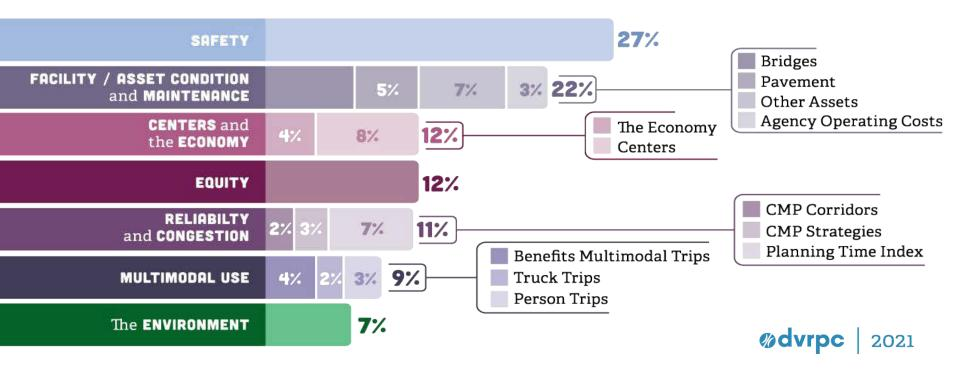


Allocating **Transit** Funds by Project Category



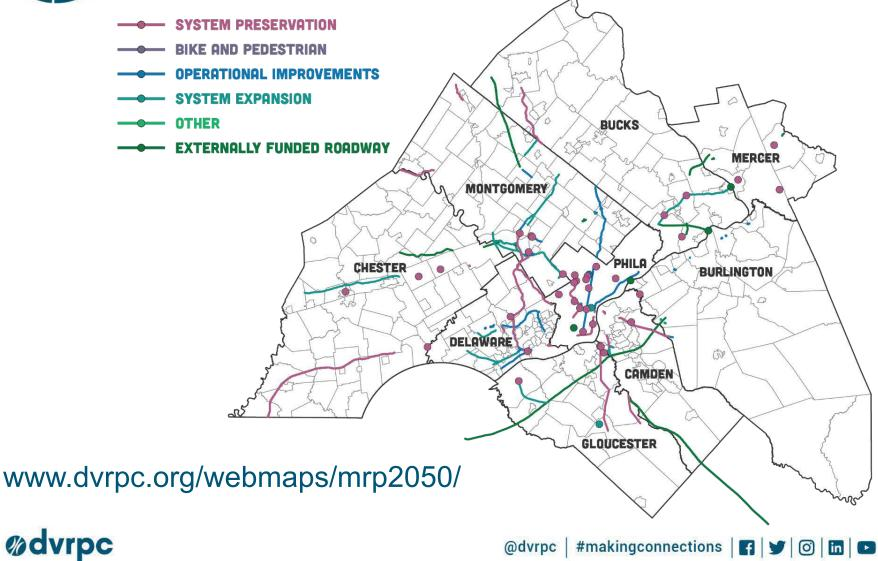


Decision Making that Supports the Regional Vision



ødvrpc

Major Regional Projects







Policy Manual www.dvrpc.org/plan **Ødvrpc**

Process & Analysis Manual

@dvrpc | #makingconnections | 🖪 | 🎔 | 🞯 | 🛅 | 🗈



DVRPC & Planning Partner Collaboration

- Financial Plan
- Consistency Between Plans
- Annual Work Program
- Grants
 - Transportation & Community Development Initiative (TCDI)
 - Applications
 - Bipartisan Infrastructure Law
 - PennDOT Multimodal Fund
- Municipal Implementation Toolbox
- Project Development
- Ødvrpc Staff Dialogue / Knowledge Transferringconnections | | | ◎ | □ | ■



Public Comments Received

492 Total:

- 219 Bicycle Coalition of Greater Philadelphia & the Circuit Coalition.
- 106 No roadway widening.
 - 26 Opposition to I-95 reconstruction (no widening).
- 87 Plan projects do not support Environmental Justice & climate goals, particularly I-95 & US 30.
- 70 Other: Change funding priorities to transit, bike, ped; Stronger response to climate change and equity; Specific projects; and Anti-Vision Zero.
- 10 flagged as inappropriate.

ødvrpc

Alignment Between Frequent Comments & the Plan

Plan Builds Regional Consensus On:

- Focus on system preservation.
- Expansion of transit, bike, and pedestrian facilities.
- Limited roadway system expansion.
- Linking land use and transportation.
- Vision Zero goal & strategies.
- Respond to climate change through reduction of greenhouse gas emissions and infrastructure resiliency.
- Focus on more equitable investments and transportation access.



Process & Analysis Manual:

- More clearly noting that Circuit Trail projects can advance into the TIP as 'illustrative' projects.
- Added description of all federal and state funding types and their eligible uses.
- Discussion about challenges in delivering bike and pedestrian projects.

Policy Manual:

- Note need for more investment in land preservation.
- Clarify the financial plan (non-major regional projects in TIP, separate roadway & transit budgets, year-of-expenditure \$s).
- Note that the Plan shapes the pipeline of projects and regional planning agenda.
- Notes where more work needs to be done.



- Implementing Connections 2050
- Connections 2050 Explorer (GIS Story Map)
- Updating Municipal Implementation Toolbox
- Updating & Enhancing Tracking Progress
- Evaluating How Local Governments Use the Plan
- Updating TIP-LRP Project Evaluation Criteria
- Building & Updating Transportation and Land Use Models





2050 Tracking Progress



ødvrpc

@dvrpc | #makingconnections | 🛐 | 🕑 | 🛅 | 🗈

Lots of DVRPC Programs Help to Implement the Plan

- Unified Planning Work Program (UPWP)
- Transportation Improvement Program (TIP)
- Transportation and Community Development Initiative (TCDI)
- Air and Water Quality Programs
- Energy and Climate Change Initiatives
- Municipal Outreach Program
- Transit, Bike, and Pedestrian Planning
 Regional Trails Program
- Transportation System Management & Operations
- And More...

ødvrpc



- Build on Existing Plan
- Expand on Dispatches Scenarios
- More Equity Analysis
- Major Updates to Financial Plan & Plan Centers





PLAN for GREATER PHILADELPHIA

Thank You!

www.dvrpc.org/plan

Jackie Davis | jdavis@dvrpc.org Brett Fusco | bfusco@dvrpc.org

The section al planning commission

CONNECT WITH US www.dvrpc.org f |) 0 | in | >

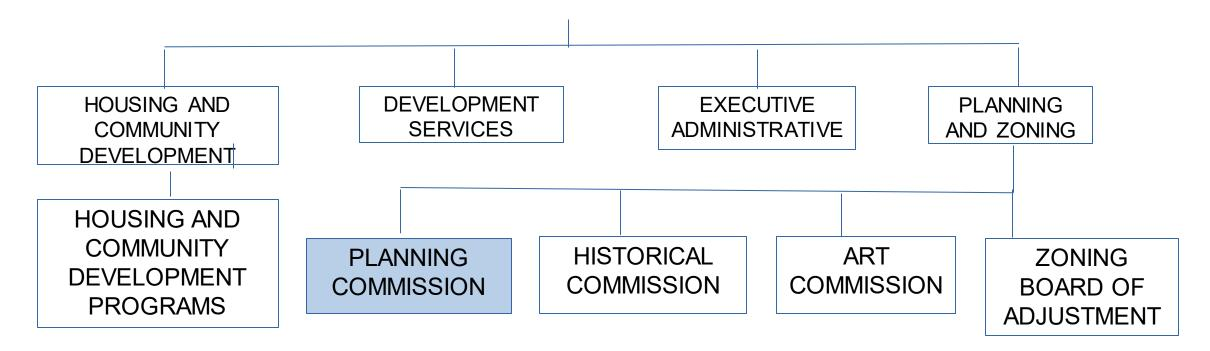
DVRPC Public Participation Task Force March 1, 2022



PHILADELPHIA CITY PLANNING COMMISSION



DEPARTMENT OF PLANNING AND DEVELOPMENT





PUBLIC BOARDS AND COMMISSIONS

- Planning Commission
- Civic Design Review
- Art Commission + Sign Committee
- Zoning Board
- Historical Commission + Committees
- PRA Design Review
- Rebuild Design Excellence

Department of Planning and Development | Homepage | City of Philadelphia

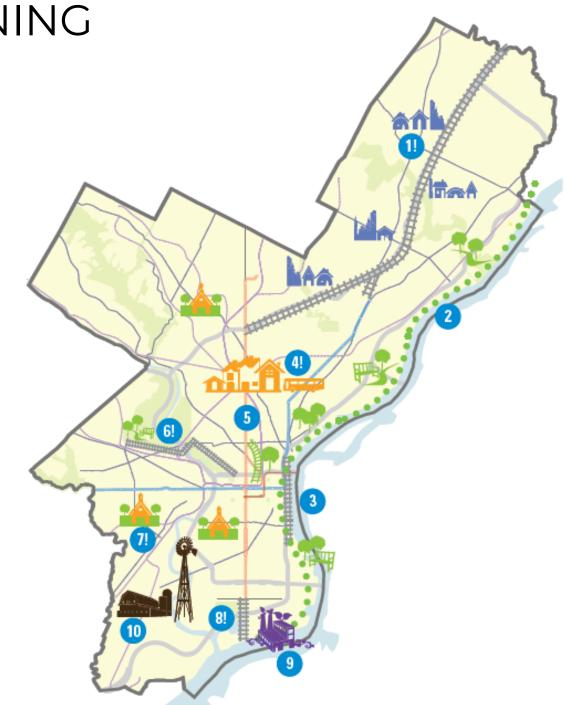
Department of Planning and Development

Creating strong neighborhoods with empowered residents.

PHILADELPHIA CITY PLANNING COMMISSION

Required by Philadelphia Home Rule Charter:

- Physical Development Plan of the City – The Comprehensive Plan
- Zoning Ordinances, Maps, and Amendments
- Capital Program and Budget
- Streets and Land Subdivisions
- Recommendations to Council



THE COMPREHENSIVE PLAN

Philadelphia2035

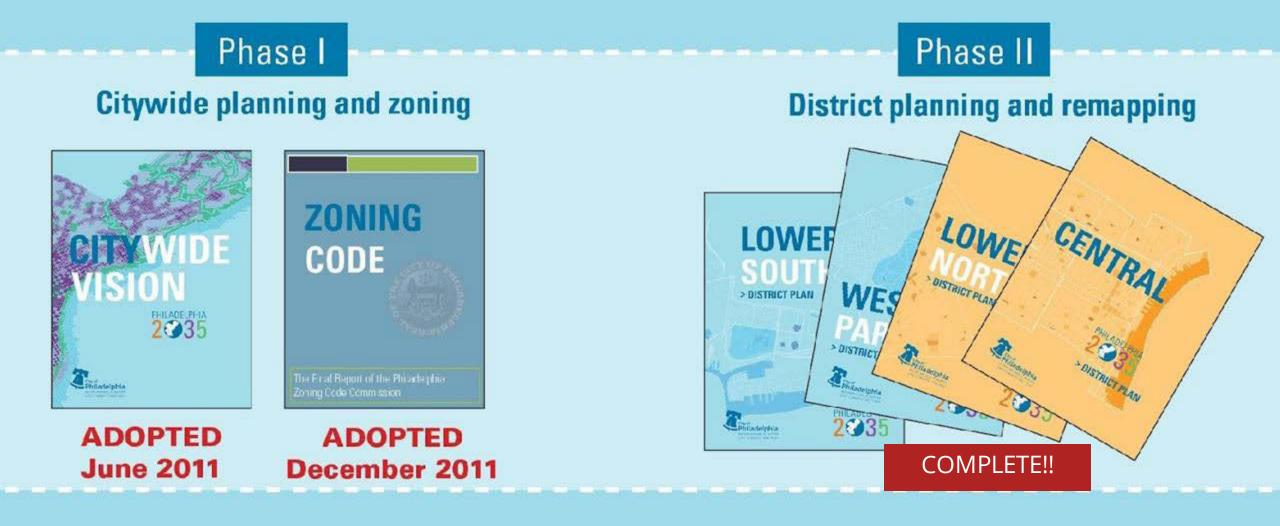
WHY COMPREHENSIVE PLAN?

- Guide City budgets and investments in the built environment
- Collaborate across departments
- Make development more predictable
- Highlight neighborhood needs

INTEGRATED PLANNING & ZONING PROCESS



INTEGRATED PLANNING & ZONING PROCESS



PHASE I | CITYWIDE VISION



- Establish a 25-year vision for the City of Philadelphia
- Broad, citywide goals and recommendations
- Included extensive research, public engagement, collaborations with other city departments

PHASE I | CITYWIDE VISION

Philadelphia2035 is organized into three themes:

THRIVE



Neighborhoods Improve neighborhood livability



Economic Development Make Philadelphia more competitive in the metropolitan region



Land Management Capitalize on land assets

CONNECT



Transportation

Improve transportation safety, efficiency, and convenience

Utilities

Adapt utility services to changing technology and consumption patterns

RENEW



Open Space

Increase equitable access to our open-space resources



Environmental Resources

Fulfill city obligations to meet ambitious federal environmental standards



Historic Preservation

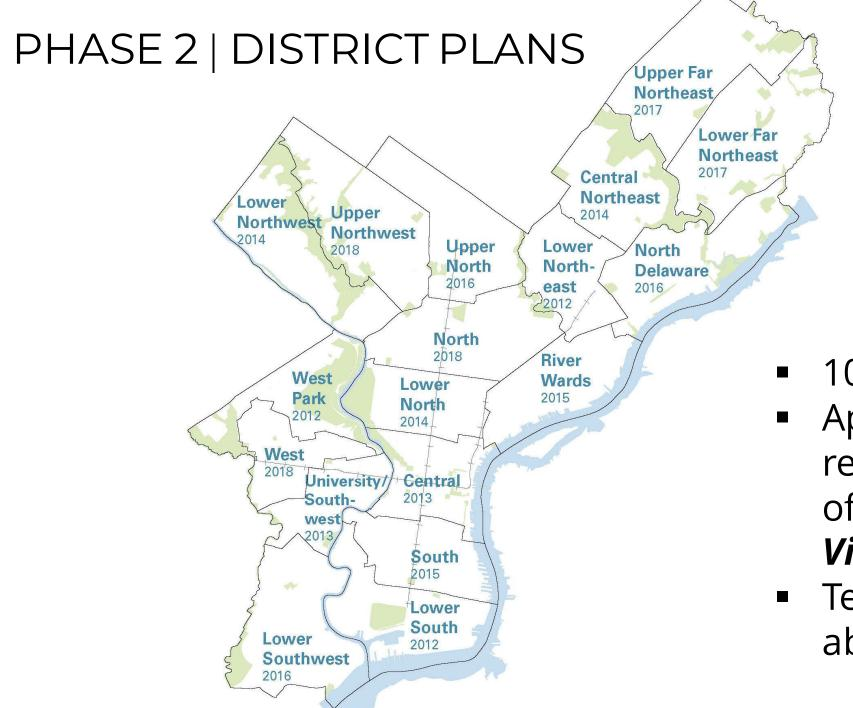
Preserve and reuse historic resources



Public Realm

Achieve excellence in the design and quality of Philadelphia's built environment





- 10-year time frame
- Apply the recommendations of the *Citywide Vision*
- Tell specific story about each district

PHASE 2 | DISTRICT PLANS PUBLIC INVOLVEMENT

PHASE 2 | DISTRICT PLANS PUBLIC INVOLVEMENT

Steering Committee

Representatives from civic & business associations, major land owners & institutions, city agencies

One-on-One meetings

With various groups and agencies to determine needs and goals

Public Meetings

At least three meetings in the district




PHASE 2 | DISTRICT PLANS RECOMMENDATIONS

District-specific recommendations

LNW 5: Preserve existing character and density of single-family neighborhoods with the correct zoning

USW 34: Find funding for a feasibility study to design a bike trail on the Lower Schuylkill River

CTR 56: Create stormwater management parks and open space in the former Callowhill Industrial District to manage stormwater and incentivize development



PHASE 2 | DISTRICT PLANS FOCUS AREAS



> 8th and Race Streets, with narrower roadway and new construction

8th and Race Streets, looking east 2012

PHASE 2 | DISTRICT PLANS ZONING



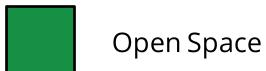
Industrial

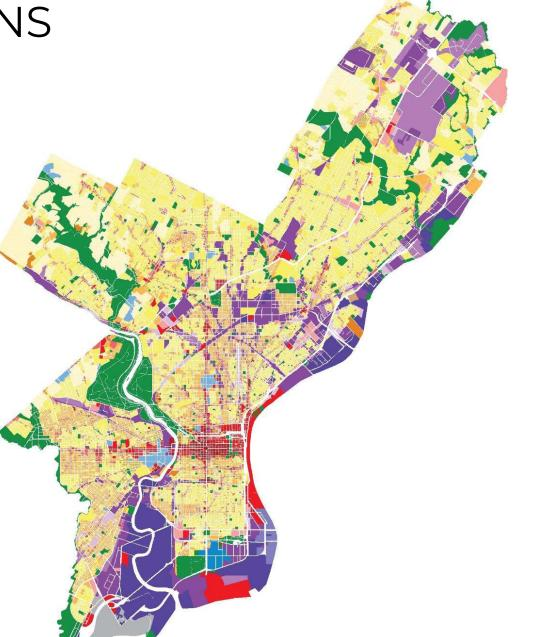


Low Density Residential



Medium Density Residential





PHILA2035 | IMPLEMENTATION COORDINATION

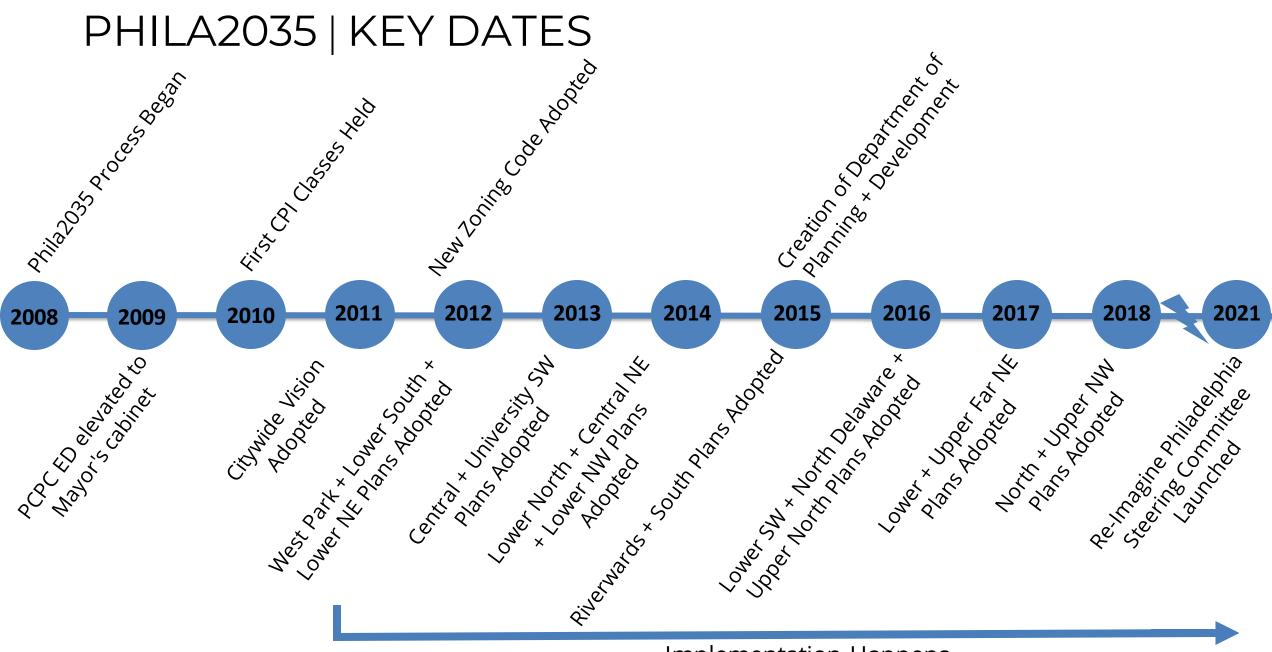


THRIVE	CONNECT	RENEW
COMMERCE DEPARTMENT	STREETS DEPARTMENT	PARKS & RECREATION
DIV. OF HOUSING &	OTIS	WATER DEPARTMENT
COMMUNITY DEVELOPMENT	PENNDOT	OFFICE OF SUSTAINABILITY
PIDC	SEPTA	HISTORICAL
РНА	PPA	COMMISSION

PHASE 3 | IMPLEMENTATION

Implementation Strategies

- Apply for funding for follow-up studies and construction DVRPC!
- Collaborate with partners on projects align priorities and reduce redundancy
- Work with City Council on legislation
- Support grant-funded projects and advise about Capital Program and Budget
- Elevate City priorities to a regional level



Implementation Happens

NEXT COMPREHENSIVE PLAN

Re-Imagine Philadelphia

RE-IMAGINE PHILADELPHIA STEERING COMMITTEE

- Community members from applications:
 - Geography, Income, Race/ethnicity, Ability, Experience, Education, Interest
- Community members from Commissions:

African American Males, Youth, Aging, Faith-based and Interfaith, Asian and Pacific Islander, African and Caribbean American, People with Disabilities, Millennial, Criminal Justice/Re-entry, Peer Culture Transformation, Food Policy, Hispanic/Latinx, LGBTQ

City departments

THANK YOU and Stay Tuned!

www.phila2035.org

www.phila.gov/cityplanning

https://bit.ly/dpdvideos Philadelphia Department of Planning and Development - YouTube



	PHILADELPHIA CITY PLANNING COMMISSION
Introduction to Zoning	Philadelphi
Zoning	



